

# Sheringham Shoal and Dudgeon Offshore Wind Farm Extension Projects

Draft Statement of Common Ground: Marine Management Organisation

**Revision A** February 2023

Document Reference: 12.11

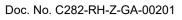








Title:	Title:		
Sheringham Shoal and Dudgeon Offshore Wind Farm Extension Projects Draft Statement of Common Ground: Marine Management Organisation			
PINS Document	no.: 12.11		
Document no.: C	282-RH-Z-GA-00201		
Date:	Classification		
February 2023	Final		
Prepared by:			
Royal Haskoning	gDHV		
Approved by:		Date:	
Tom Morris, Equ	inor	February 2023	
, 1		•	





#### **Table of Contents**

1	Introduction	6
1.1	Background	6
1.2	Consultation with the MMO	8
1.3	Ongoing Workstreams Relevant to this SoCG	8
1.4	Summary of 'Agreed', 'Not Agreed' and 'In Discussion' Matters	8
2	Statement of Common Ground	9
2.1	Draft Development Consent Order	9
2.2	Seabed Expert Topic Group Topics	.13
2.3	Marine Mammal Ecology	
2.4	Stage 1 CSCB MCZA and In-Principle CSCB MCZ MEEB Plan	
2.5	Draft, Outline and In-Principle DCO Documents	
3	Signatures	
Referer	nces	
	1	
_	ETG Agreement Log	
	Mammals ETG Agreement Log	
	ETG Agreement Log	
	of Tables  : Topics included in the draft SoCG. Asterisk denotes Seabed Expert Topic Group (ETG) topics	6
Table 2	: Position status key	8
Table 3	: Summary of consultation with the MMO regarding the Draft DCO and DMLs	9
	: Topics agreed, in discussion or not agreed in relation to Draft DCO and DMLs	
	: Summary of consultation with the MMO regarding Seabed ETG topics	
	: Topics agreed, in discussion or not agreed in relation to MGOPP	
	Topics agreed, in discussion or not agreed in relation to marine water and sediment quality	
	: Topics agreed, in discussion or not agreed in relation to benthic ecology	
	: Topics agreed, in discussion or not agreed in relation to fish and shellfish ecology 0: Summary of consultation with the MMO regarding marine mammal ecology	
	1: Topics agreed, in discussion or not agreed in relation to marine mammal ecology	
	2: Summary of consultation with the MMO regarding Stage 1 CSCB MCZ Assessment and MEEB.	
	3: Topics agreed, in discussion or not agreed in relation to the Stage 1 CSCB MCZ Assessment	
	4: Topics agreed, in discussion or not agreed in relation to MEEB – planting of native oyster bed in	
	ACZ	
Table 1	5: Summary of consultation with the MMO regarding draft, outline and in-principle DCO documents	41
	6: Topics agreed, in discussion or not agreed in relation to draft, outline and in-principle D	
docume	nts	.43



# **Glossary of Acronyms**

Cefas	Centre for Environment, Fisheries and Aquaculture Science
CIA	Cumulative Impact Assessment
CSCB	Cromer Shoal Chalk Beds
CSIMP	Cable Specification Installation and Monitoring Plan
DCO	Development Consent Order
DEL	Dudgeon Extension Limited
DEP	Dudgeon Offshore Wind Farm Extension Project
DML	Deemed Marine Licence
DOW	Dudgeon Offshore Wind Farm
EIA	Environmental Impact Assessment
EPP	Evidence Plan Process
ES	Environmental Statement
ETG	
HRA	Expert Topic Group
	Habitats Regulations Assessment
MEEB	Measures of Equivalent Environmental Benefit
MGOPP	Marine Geology, Oceanography and Physical Processes
MHWS	Mean High Water Springs
MMMP	Marine Mammal Mitigation Protocol
MMO	Marine Management Organisation
MW	Megawatt
NNDC	North Norfolk District Council
PEIR	Preliminary Environmental Information Report
PEMP	Project Environmental Management Plan
RR	Relevant Representation
RIAA	Report to Inform Appropriate Assessment
SAC	Special Area of Conservation
SEL	Scira Extension Limited
SEP	Sheringham Offshore Wind Farm Extension Project
SNS	Southern North Sea
SoS	Secretary of State
SOW	Sheringham Shoal Offshore Wind Farm



# **Glossary of Terms**

Dudgeon Offshore Wind Farm Extension Project (DEP)	The Dudgeon Offshore Wind Farm Extension onshore and offshore sites including all onshore and offshore infrastructure.
Evidence Plan Process (EPP)	A voluntary consultation process with specialist stakeholders to agree the approach, and information to support, the EIA and HRA for certain topics.
Expert Topic Group (ETG)	A forum for targeted engagement with regulators and interested stakeholders through the EPP.
Sheringham Shoal Offshore Wind Farm Extension Project (SEP)	The Sheringham Shoal Offshore Wind Farm Extension onshore and offshore sites including all onshore and offshore infrastructure.
The Applicant	Equinor New Energy Limited. As the owners of SEP and DEP, Scira Extension Limited and Dudgeon Extension Limited are the named undertakers that have the benefit of the DCO. References in this document to obligations on, or commitments by, 'the Applicant' are given on behalf of SEL and DEL as the undertakers of SEP and DEP.



#### 1 Introduction

### 1.1 Background

This draft Statement of Common Ground (SoCG) has been prepared by Equinor New Energy Limited (the Applicant) and the Marine Management Organisation (MMO). It identifies areas of the Sheringham Shoal Offshore Wind Farm Extension Project (SEP) and Dudgeon Offshore Wind Farm Extension Project (DEP) Development Consent Order (DCO) application (the Application) where matters are agreed, not agreed or that remain under discussion between the parties.

Rev. A

- 2. The Applicant has had regard to the Planning Act 2008: Guidance for the examination of applications for development consent (Department for Communities and Local Government, 2015) when compiling this draft SoCG.
- 3. This draft SoCG has been structured to reflect topics of the Application which are of interest to the MMO. The applicable matters considered within this draft SoCG apply to the MMO's statutory remit which includes advising offshore wind farm developers on the aspects of a project that may have an impact on the marine area or those who use it. In relation to the Deemed Marine Licences (DML), the MMO is the delivery body responsible for post-consent monitoring, variation, enforcement and revocation of provisions relating to the marine environment. As such, the MMO has a keen interest in ensuring that provisions drafted in a DML enable the MMO to fulfil these obligations.
- Table 1 presents the topics included in the draft SoCG with the Applicant and the MMO.

Table 1: Topics included in the draft SoCG. Asterisk denotes Seabed Expert Topic Group (ETG) topics

Topic/Chapter	Reference	Evidence Plan Process (EPP) (Yes/No)
Draft DCO and DMLs	APP-024	N/A
Marine Geology, Oceanography and Physical Processes (MGOPP)*	APP-092	Yes
Marine Water and Sediment Quality*	APP-093	Yes
Benthic Ecology*	APP-094	Yes
Fish and Shellfish Ecology*	APP-095	Yes
Marine Mammal Ecology	APP-096	Yes
Stage 1 Cromer Shoal Chalk Beds (CSCB) Marine Conservation Zone (MCZ) Assessment	APP-077	Yes
Measures of Equivalent Environmental Benefit (MEEB)	APP-083	Yes
Outline, in-principle and draft DCO documents:	-	Yes
Draft Marine Mammal Mitigation Protocol (MMMP) (APP-288)		



Topic/Chapter	Reference	Evidence Plan Process (EPP) (Yes/No)
In-Principle Site Integrity Plan for the Southern North Sea (SNS) Special Area of Conservation (SAC) (APP-290)		
Offshore In Principle Monitoring Plan (APP- 289)		
Outline Project Environmental Management Plan PEMP (APP-297)		
Outline Offshore Operations and Maintenance Plan (OOMP) (APP-296)		
Outline CSCB MCZ Cable Specification, Installation and Monitoring Plan (CSIMP) (APP-291)		
Disposal Site Characterisation Report (APP-300)		

- 5. It is agreed that, whilst the MMO retains an interest in the following areas with respect to the provisions set out in the DCO and DMLs, the MMO defers to other parties for these topics and has made little or no comment in relation to the technical assessments associated with them. Therefore, these topics have not been included in the SoCG:
  - Offshore Ornithology;
  - Commercial Fisheries;
  - Shipping and Navigation;
  - Offshore Archaeology and Cultural Heritage;
  - Aviation and Radar;
  - Seascape and Visual Impact Assessment;
  - · Habitats Regulations Assessment (HRA) Derogation; and
  - Petroleum Industry and Other Marine Users.
- Further detail of those topics included in the EPP can be found in the Consultation Report Appendices (APP-030).
- 7. Topic specific matters agreed, not agreed and matters that remain under discussion between the Applicant and the MMO are included within this draft SoCG. Matters that are not yet agreed will be the subject of ongoing discussion between the Applicant and the MMO to reach agreement wherever possible, or to refine the extent of disagreement between parties.
- 8. Throughout the draft SoCG the phrase "Agreed" identifies any point of agreement between the Applicant and the MMO. The phrase "Not Agreed" identifies any point that is not agreed between the Applicant and the MMO.



#### 1.2 Consultation with the MMO

- The Applicant has engaged with the MMO on the Projects during the pre-Application process, both in terms of informal non-statutory engagement and statutory consultation carried out pursuant to Section 42 of the Planning Act 2008.
- 10. During the statutory Section 42 consultation, the MMO provided comments on the Preliminary Environmental Information Report (PEIR) by way of a letter dated the 10<sup>th</sup> of June 2021.
- Further to this, numerous meetings were held with the MMO through the EPP.
   These are detailed throughout the SoCG and minutes of the meetings are provided as Appendices to the Consultation Report (APP-030).

#### 1.3 Ongoing Workstreams Relevant to this SoCG

- 12. The following document has been submitted at Deadline 1 to address matters raised within the MMO relevant representation (RR):
  - Marine Plan Policy Review (document reference 13.6) to address the MMO RR
    comment requesting for a single document to be provided which identifies the
    relevant East Inshore and East Offshore Marine Plans and demonstrates how
    SEP and DEP comply with these.

### 1.4 Summary of 'Agreed', 'Not Agreed' and 'In Discussion' Matters

- 13. In order to easily identify whether a matter is 'agreed', 'not agreed' or 'in discussion', the colour coding system set out in **Table 2** has been used.
- 14. Details on specific matters that are 'agreed', 'not agreed' or 'in discussion' between the Applicant and the MMO are presented in Table 4, Table 6, Table 7, Table 8, Table 9, Table 11, Table 13, Table 14 and Table 16.

Table 2: Position status kev

Position Status	Position Colour Coding
Agreed	Agreed
The matter is considered to be agreed between the parties.	
Not Agreed – no material impact	Not Agreed – no material impact
The matter is not agreed between the parties; however, the outcome of the approach taken by either the Applicant or the MMO is not considered to result in a material impact to the assessment conclusions and the matter is considered to be closed for the purposes of this SoCG. Discussions on these matters have concluded.	
Not Agreed – material impact	Not Agreed – material impact
The matter is not agreed between the parties and the outcome of the approach taken by either the Applicant or the MMO is considered to result in a materially different impact to the assessment conclusions. Discussions on these matters have concluded.	
In discussion	In discussion



Position Status	Position Colour Coding
The matter is neither 'agreed' nor 'not agreed' and is a matter where further discussion is required between the parties (e.g. where documents are yet to be shared with the MMO).	

#### 2 Statement of Common Ground

15. A summary of the consultation undertaken to date with the MMO and the matters agreed, in discussion or not agreed (based on discussions and information exchanged between the Applicant and the MMO during the pre-application and examination phases of the Application) are set out below for each of the draft SoCG topic areas.

#### 2.1 Draft Development Consent Order

16. A summary of the consultation relating to the draft DCO and DMLs is provided in **Table 3**.

Table 3: Summary of consultation with the MMO regarding the Draft DCO and DMLs

Date	Contact Type	Topic		
Pre-Application				
March to August 2022	Meeting	Regular monthly meeting with the MMO to provide general project updates which on occasion included discussion of matters related to the drafting of the DCO and DMLs. At the meeting on 19/05/2022 the regular monthly meeting slot was used to talk through the draft version of the Draft DCO, providing the opportunity for the MMO to raise any initial queries.		
09/05/2022	Email	Draft version of the Draft DCO shared with the MMO for review and comment. Comments received from the MMO on the 20 <sup>th</sup> of June 2022.		
Post-Application				
September to present	Meeting	Continuation of the regular monthly meeting described above. At the meeting on 12/01/2023 this regular slot was used to discuss the MMO's RR comments on the DCO/DMLs and also to run through the draft SoCG.		



Table 4: Topics agreed, in discussion or not agreed in relation to Draft DCO and DMLs

Table	ble 4: Topics agreed, in discussion or not agreed in relation to Draft DCO and DMLs				
ID	The Applicant Position	The MMO Position	Position Summary		
1	The wording of the following Article is appropriate and adequate:	The MMO is satisfied with the wording of Article 5.	Agreed		
	Article 5 (Benefit of the Order)				
2	The wording of the following conditions is appropriate and adequate with respect to the timescales associated with the submission of documentation:  Condition 13 (pre-construction plans and documentation) of Schedule 10  Condition 13 (pre-construction plans and documentation) of Schedule 11  Condition 12 (pre-construction plans and documentation) of Schedule 12  Condition 12 (pre-construction plans and documentation) of Schedule 13	The MMO have raised a number of concerns in relation to the timescales associated with the submission of documentation RR (RR-053). The MMO understands that the Applicant intends to respond to these at Deadline 1. Following review of these, the MMO anticipate being able to provide an updated position.	In discussion		
3	The interpretations of all terms within the following sections of the DCO and DMLs are appropriate and adequate:  • Article 2 (Interpretation)  • Paragraph 1 (Interpretation), Part 1 of Schedules 10, 11, 12 and 13	Within the MMO RR (RR-053) the MMO provided recommended wording for the definition of 'maintain' regard to the definition of 'maintain" which removed references to 'adjust' and 'alter'. The MMO consider the current definition is not in-line with the MMO's interpretation of maintain/maintenance; 'upkeep or repair an existing structure or asset wholly within its existing three-dimensional boundaries'.  The MMO understands that the Applicant intends to respond to this comment at Deadline 1. Following review of this, the MMO anticipate being able to provide an updated position.	In discussion		
4	The following wording in relation to materiality is appropriate and adequate:  "Any amendments to or variations from the approved details, plans or schemes must be in accordance with the principles and assessments	Within the MMO RR (RR-053) it is noted that the MMO strongly considers that the activities authorised under the dDCO and DML should be limited to those that are assessed within the Environmental Impact Assessment ("EIA"), and so	In discussion		





ID	The Applicant Position	The MMO Position	Position Summary
	set out in the environmental statement. Such agreement may only be given where it has been demonstrated to the satisfaction of the MMO that it is unlikely to give rise to any materially new or materially different environmental effects from those assessed in the environmental statement."	the statement within the DML "Such agreement may only be given where it has been demonstrated to the satisfaction of the MMO that it is unlikely to give rise to any materially new or materially different environmental effects from those assessed in the environmental statement" should be updated to clarify this.	
		The MMO understands that the Applicant intends to respond to this comment at Deadline 1. Following review of this, the MMO anticipate being able to provide an updated position.	
5	The wording of the following article is appropriate and adequate:	The MMO is satisfied with the wording of Article 38.	Agreed
	Article 38 (Certification of plans and documents, etc.)		
6	The wording of the following article is appropriate and adequate:	The MMO appreciates the inclusion of the wording "(2) For the	Agreed
	Article 43 (Arbitration)	avoidance of doubt, any matter for which the consent of the Secretary of State or the Marine Management Organisation is required under any provision of this Order shall not be subject to arbitration."	
		Therefore, the MMO are satisfied with the wording of Article 43.	
7	The wording of the following provision is appropriate and adequate:  • Schedule 1 (Authorised Project)	Within the MMO RR (RR-053) it is noted that in addition to the section <i>Further associated development</i> the MMO would like clarity on where the disposal volumes for drill arisings in connection with any foundation drilling are within the draft DCO (dDCO)/DML. The MMO believes that drill arising should be explicitly stated within the dDCO/DML and the following section should be included in the above Article:	In Discussion
		(f) disposal of drill arisings in connection with any foundation drilling up to a total of XX cubic metres	
		Furthermore the MMO recommends including a provision for permitting the temporary deposit and removal of any equipment required to undertake the monitoring and mitigation	



Doc. No. C282-RH-Z-GA-00201

ID	The Applicant Position	The MMO Position	Position Summary
		activities outlined in the DML/ Post consent plans, under Part 2 Article 1 – Ancillary works.	
		The MMO understands that the Applicant intends to respond to these comments at Deadline 1. Following review of this, the MMO anticipate being able to provide an updated position.	
8	The wording of the following article is appropriate and adequate:  • Article 4 (Maintenance of the authorised project)	As previously mentioned in this table the MMO raised concerns around the definition of maintain, which would impact the undertaking of this article, however the MMO are satisfied with the overall wording of Article 4.	Agreed
9	The wording of the following article is appropriate and adequate:  • Article 31 (Deemed marine licences under the 2009 Act)	The MMO are satisfied with the wording of Article 31.	Agreed



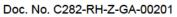
#### 2.2 Seabed Expert Topic Group Topics

17. The Seabed ETG includes MGOPP, marine water and sediment quality, benthic ecology and fish and shellfish ecology. A summary of the consultation relating to these topics is provided in Table 5. Consultation with regard to the Stage 1 CSCB MCZ Assessment and MEEB, whilst discussed at the Seabed ETG meetings, is covered separately in Table 12. The Seabed ETG Agreement Log is provided in Annex 1.

Rev. A

Table 5: Summary of consultation with the MMO regarding Seabed ETG topics

Date	Contact Type	Topic
Pre-Applicati	ion	
07/10/2019	Report	Submission of the SEP and DEP <b>Scoping Report</b> (APP-281). The Scoping Report outlined the existing environment, the impacts to be assessed in the ES, data gathering and key aspects of the assessment.
		A Scoping Opinion was received on the 6 <sup>th</sup> of November 2019.
11/09/2019	Report	Export cable corridor survey scope documents shared with MMO and Natural England for agreement / approval. The survey results were summarised in a report on <b>Sedimentary Processes in the CSCB MCZ</b> (APP-182) and at ETG 2. The ETG agreed that the export cable corridor geophysical survey results were adequate, but that there was a need to review the benthic survey results separately.
30/10/2019	Meeting	Seabed ETG 1: Summary of the Projects, consenting approach and progress of the geophysical survey of the offshore cable corridor options was provided alongside general export cable corridor site selection matters and the approach to baseline characterisation for topic specific assessments.
02/06/2020	Meeting	Seabed ETG 2: ETG attendees were informed that Weybourne was selected as the preferred landfall location following a technical feasibility study. Discussion of completed, planned and potentially required surveys was also undertaken.
		Production of a physical processes method statement (see below) and MCZ assessment screening results were also presented and discussed.
June 2020	Report	Physical Processes Method Statement (Appendix 6.1 (APP-180)) provided to build upon the information within the Scoping Report (APP-281), in outlining the proposed approach to be taken (e.g. assessment methodologies) and considerations to be made in the assessment of MGOPP (including the intertidal areas of the landfall) effects.
15/07/2020	Written response	Following the ETG 2 meeting, the Applicant shared a document alongside the ETG 2 meeting minutes (see Consultation Report Appendix – Evidence Plan (APP-030)) requesting input from the MMO on a number of matters relating to e.g. adequacy of baseline data collection, impacts to be scoped in, CIA projects and activities, survey sample analysis and reporting etc.
July 2020	Report	Consultation on ES Appendix 6.3 Sedimentary Processes in the Cromer Shoal Chalk Beds MCZ (APP-182) was undertaken to inform the approach to assessment within the MCZ. This appendix, alongside ES Appendix 6.4 Sheringham Shoal Nearshore Cable Route – British Geological Survey Shallow Geological Assessment (APP-183), provides a detailed analysis of the geology and transport



equinor '

Date	Contact Type	Topic	
		processes in the CSCB MCZ which fed into ES Chapter 6 MGOPP (APP-092) and the Stage 1 CSCB MCZ Assessment (APP-077).	
03/02/2021	Meeting	<ul> <li>Seabed ETG 3:</li> <li>Project update including requirement for an interlink cable corridor between the DEP North and South array areas provided.</li> <li>ETG informed of potential requirement for cable protection within the CSCB MCZ.</li> <li>ETG were provided with an update on progress relating to the preparation of the PEIR. It was noted that topic specific assessments were being drafted and the approach to that drafting was presented.</li> <li>ETG informed that the British Geological Survey (BGS) were commissioned to review geophysical survey data and existing geotechnical information to further characterise seabed geology, including the depth of surface sediments.</li> </ul>	
10/06/2021	Written submission	MMO response to Section 42 consultation on PEIR. Appendix 4 of the Consultation Report (APP-033).	
16/08/2021	Meeting	Seabed ETG 4: Discussions focussed on stakeholder comments received on the PEIR with a view to agreeing a way to address them where relevant.	
03/02/2022	Report	A draft version of the <b>Outline CSCB MCZ CSIMP</b> (APP-291) and its appendices was shared for pre-application consultation. Comments received and the Applicant's responses are presented within the version submitted with the DCO application.	
14/03/2022	Meeting	<ul> <li>Seabed ETG 5:</li> <li>Discussed development of the Outline CSCB MCZ CSIMP (APP-291).</li> <li>Confirmed that numerical wave modelling (see the Wave Climate Assessment (APP-181)) was now being undertaken.</li> <li>Discussed the proposals for the offshore temporary work orders.</li> <li>Discussed pending agreements within the Agreement Logs (see Consultation Report - Evidence Plan (APP-030)).</li> </ul>	
06/04/2022	Report	<ul> <li>The Applicant consulted on proposals to include an additional temporary works area buffer zone to its offshore Order Limits. Revised Order Limits and Temporary Works Area, consisted of the following changes:</li> <li>A 750m buffer either side of the export and interlink cable corridors; and</li> <li>A 200m extension buffer to the SEP and DEP wind farm sites.</li> <li>To understand any potential impacts associated with these changes, the Applicant published an Offshore Temporary Works Order Limits Environmental Report (Royal HaskoningDHV, 2022). The report summarised the proposed changes and considered any potential impacts to the Environmental Impact Assessment (EIA) for SEP and DEP associated with the inclusion of the offshore works area.</li> <li>The report identified some minor changes to the initial assessment presented in the previous consultation held between 29 April 2021 and 10 June 2021 on the Preliminary Environmental Information Report (PEIR). The Applicant therefore undertook a targeted consultation with</li> </ul>	



#### Draft Statement of Common Ground: MMO

Doc. No. C282-RH-Z-GA-00201

Rev. A

Date	Contact Type	Topic
		statutory offshore consultees between 6 April and 18 May 2022 to receive feedback on these proposed changes prior to submission of the DCO application.
		The MMO confirmed in a response on 24/06/2022 that they had no objections to the extension of the Order Limits to include the temporary works area.
Post-Applicat	tion	
September to present	Meeting	Continuation of the regular monthly meeting described above. At the meeting on 12/01/2023 this regular slot was used to discuss the MMO's RR comments on the DCO/DMLs and also to run through the draft SoCG.

Page 15 of 93



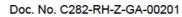
Table 6: Topics agreed, in discussion or not agreed in relation to MGOPP

Table	able 6: Topics agreed, in discussion or not agreed in relation to MGOPP			
≘	The Applicant Position	The MMO Position	Position Summary	
EIA -	- Policy and Planning			
1	All relevant plans and policies have been identified in Section 6.4 of Environmental Statement (ES) Chapter 6 MGOPP (APP-092) and these have been appropriately considered in the assessment.	Within the MMO RR (RR-053), the MMO has requested for a single document to be provided which identifies the relevant East Inshore and East Offshore Marine Plans and demonstrates how SEP and DEP comply with these. As noted in Section 1.3, the Applicant has submitted at Deadline 1 a Marine Plan Policy Review document (document reference 13.6) which aims to address this matter. Following review of this the MMO anticipates being able to provide an updated position.	In discussion	
EIA -	- Baseline Environment			
2	Existing and Project specific survey data collected is sufficient to inform the assessment.	This was discussed during the Evidence Plan Process as described in Table 5 which agreed the approach to survey data collection.	Agreed	
EIA -	- Assessment Methodology			
3	The impact assessment methodologies used for the EIA provide an appropriate approach to assessing potential impacts of the Projects.	This was discussed during the Evidence Plan Process as described in Table 5 which agreed the approach to assessment methodologies.	Agreed	
4	The worst case scenario presented in the assessment is appropriate.	Comments received on the approach to defining and presenting the worst-case scenario from the MMO in their Section 42 response were addressed for the ES.	Agreed	
EIA	- Project-Alone Assessment Conclusions			
5	The conclusions of the assessment of impacts for construction, operation and decommissioning are agreed.	The MMO currently have no concerns with the conclusions of the assessments, however the MMO are currently awaiting further advice from technical specialists and will be able to provide an updated position following receipt of this.	In discussion	





ID	The Applicant Position	The MMO Position	Position Summary
EIA -	- Cumulative Impact Assessment (CIA) Conclusions		
6	The conclusions of the assessment of cumulative impacts are agreed.	The MMO currently have no concerns with the conclusions of the assessments, however the MMO are currently awaiting further advice from technical specialists and will be able to provide an updated position following receipt of this.	In discussion
RIA	A – Project-Alone Assessment Conclusions		
7	The conclusions of the assessment of impacts for construction, operation and decommissioning are agreed.	The MMO defer to Natural England on the RIAA however will maintain a watching brief on any HRA matters related to the DMLs.	N/A
RIA	A In-Combination Assessment Conclusions		
8	The conclusions of the assessment of cumulative impacts are agreed.	The MMO defer to Natural England on the RIAA however will maintain a watching brief on any HRA matters related to the DMLs.	N/A
Mitig	gation		
9	Given the predicted impacts of the Projects, the proposed mitigation outlined for MGOPP within the Schedule of Mitigation and Mitigation Routemap (APP-282) is appropriate.	The MMO note that the Schedule of Mitigation and Mitigation Routemap contains numerous embedded and additional mitigation. The MMO intends to review and provide comments on this document during early examination.	In discussion
Draf	t DCO		
10	The wording of the following requirements and conditions pertaining to MGOPP are appropriate and adequate:  Condition 13(1)(c) of Schedule 10, Condition 13(1)(c) of Schedule 11, Condition 12(1)(c) of Schedule 12 and Condition 12(1)(c) of Schedule 13 with reference to development of a Construction Method Statement	Ongoing discussions with Applicant regarding appropriate time frames for submission of documentation to the MMO for review.	In discussion



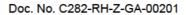


ID	The Applicant Position	The MMO Position	Position Summary
	<ul> <li>Condition 12(1)(e) of Schedule 12 and Condition 12(1)(e) of Schedule 13 with reference to development of a CSCB MCZ CSIMP</li> <li>Paragraph 2(f) of Part 1 of Schedules 10, 11, 12 and 13 with reference to the maximum volumes of material to be disposed seaward of MHWS within the SEP and DEP Order Limits</li> </ul>		



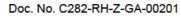
Table 7: Topics agreed, in discussion or not agreed in relation to marine water and sediment quality

ID	The Applicant Position	The MMO Position	Position Summary
EIA	– Policy and Planning		
1	All relevant plans and policies have been identified in Section 7.4 of ES Chapter 7 Marine Water and Sediment Quality (APP-093) and these have been appropriately considered in the assessment.	Within the MMO RR (RR-053), the MMO has requested for a single document to be provided which identifies the relevant East Inshore and East Offshore Marine Plans and demonstrates how SEP and DEP comply with these. As noted in Section 1.3, the Applicant has submitted at Deadline 1 a Marine Plan Policy Review document (document reference 13.6) which aims to address this matter. Following review of this the MMO anticipates being able to provide an updated position.	In discussion
EIA	- Baseline Environment		
2	Existing and Project specific survey data collected is sufficient to inform the assessment (regarding lab accreditation for contaminants analysis see the below row).	This was discussed during the Evidence Plan Process as described in Table 5 which agreed the approach to survey data collection.	Agreed
3	Licensing for disposal of dredge material at sea  The contaminants analysis undertaken by Fugro and subsequent interpretation provided in ES Chapter 7 Marine Water and  Sediment Quality (APP-093) indicates that levels of contaminants in the offshore sites are low and typical of the region. In order to obtain a licence for the disposal of dredge material at sea, a lab with MMO accreditation is required to undertake contaminants analysis. The Applicant recognises that Fugro are not an MMO accredited lab and therefore the Applicant has committed to undertake additional contaminants sampling and analysis (by an accredited lab) at the post-consent stage for the purposes of licensing for dredge disposal material at sea.	The MMO welcomes the Applicant's commitment to undertake additional contaminants analysis using an MMO accredited lab and intends to liaise with the Applicant following Deadline 1 to agree a suitable location and wording for this to be secured.	In discussion





ID	The Applicant Position	The MMO Position	Position Summary
4	The impact assessment methodologies used for the EIA provide an appropriate approach to assessing potential impacts of the Projects.	This was discussed during the Evidence Plan Process as described in Table 5 which agreed the approach to assessment methodologies.	Agreed
5	The worst case scenario presented in the assessment is appropriate.	Comments received on the approach to defining and presenting the worst-case scenario from the MMO in their Section 42 response were addressed for the ES.	Agreed
EIA-	Project-Alone Assessment Conclusions		
6	The conclusions of the assessment of impacts for construction, operation and decommissioning are agreed.	The limitations of the contaminants data (as described in the MMO RR (RR-053)) do not provide the desired levels of confidence in the data which can be ascribed to the assessment conclusions. However, due to the coarse nature of the sediments, the risk of significant impacts from contaminants is likely to be low.	Agreed
		Previous concerns raised by the MMO regarding the lab chosen for analysis but this is to be addressed throughout examination and as mentioned the applicant has committed to further analysis.	
		Based on the information presented, the current assessment conclusions are agreed.	
Mitiç	gation		
7	Given the impacts of the Projects, the proposed mitigation outlined for marine water and sediment quality within the Schedule of Mitigation and Mitigation Routemap (APP-282) is appropriate.	The MMO note that the Schedule of Mitigation and Mitigation Routemap contains numerous embedded and additional mitigation. The MMO intends to review and provide comments on this document during early examination.	In discussion
Draf	t DCO		
8	The wording of the following requirements and conditions pertaining to marine water and sediment quality are appropriate and adequate:	In Discussion – MMO still have concerns with timeframes for post-consent submission for review by the MMO	In Discussion



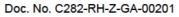


ID	The Applicant Position	The MMO Position	Position Summary
	Condition 13(1)(d)(i) of Schedule 10, Condition 13(1)(d)(i) of Schedule 11, Condition 12(1)(d)(i) of Schedule 12 and Condition 12(1)(d)(i) of Schedule 13 with reference to the Marine Pollution Contingency Plan (within the Project Environmental Management Plan) to minimise impacts of spills and discharges on the marine environment		
	Condition 13(1)(c) of Schedule 10, Condition 13(1)(c) of Schedule 11, Condition 12(1)(c) of Schedule 12 and Condition 12(1)(c) of Schedule 13 with reference to development of a Construction Method Statement		
	Paragraph 2(f) of Part 1 of Schedules 10, 11, 12 and 13 with reference to the maximum volumes of material to be disposed seaward of MHWS within the SEP and DEP Order Limits		



Table 8: Topics agreed, in discussion or not agreed in relation to benthic ecology

ID	The Applicant Position	The MMO Position	Position
			Summary
EIA	– Policy and Planning		
1	All relevant plans and policies have been identified in Section 8.4 of ES Chapter 8 Benthic Ecology (APP-094) and these have been appropriately considered in the assessment.	Within the MMO RR (RR-053), the MMO has requested for a single document to be provided which identifies the relevant East Inshore and East Offshore Marine Plans and demonstrates how SEP and DEP comply with these. As noted in Section 1.3, the Applicant has submitted at Deadline 1 a Marine Plan Policy Review document (document reference 13.6) which aims to address this matter. Following review of this the MMO anticipates being able to provide an updated position.	In discussion
EIA	- Baseline Environment		
2	Existing and Project specific survey data collected is sufficient to inform the assessment.	This was discussed during the Evidence Plan Process as described in Table 5 which agreed the approach to survey data collection.	Agreed
EIA	- Assessment Methodology		
3	The impact assessment methodologies used for the EIA provide an appropriate approach to assessing potential impacts of the Projects.	This was discussed during the Evidence Plan Process as described in Table 5 which agreed the approach to assessment methodologies.	Agreed
4	The worst case scenario presented in the assessment is appropriate.	Comments received on the approach to defining and presenting the worst-case scenario from the MMO in their Section 42 response were addressed for the ES.	Agreed
EIA	Project-Alone Assessment Conclusions		
5	The conclusions of the assessment of impacts for construction, operation and decommissioning are agreed.	The MMO will provide comments for future deadlines	In discussion
CIA	Conclusions		
	The conclusions of the assessment of cumulative impacts are agreed.	The MMO will provide comments for future deadlines	In discussion



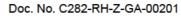


ID	The Applicant Position	The MMO Position	Position Summary
Miti	gation		
6	Given the impacts of the Projects, the proposed mitigation outlined for benthic ecology within the <b>Schedule of Mitigation and Mitigation Routemap</b> (APP-282) is appropriate.	The MMO note that the Schedule of Mitigation and Mitigation Routemap contains numerous embedded and additional mitigation. The MMO intends to review and provide comments on this document during early examination.	In discussion
Draf	t DCO		
7	The wording of the following requirements and conditions pertaining to benthic ecology are appropriate and adequate:	In Discussion – MMO still have concerns with timeframes for post-consent submission for review by the MMO	In discussion
	Condition 13(1)(c) of Schedule 10, Condition 13(1)(c) of Schedule 11, Condition 12(1)(c) of Schedule 12 and Condition 12(1)(c) of Schedule 13 with reference to development of a Construction Method Statement		
	Condition 12(1)(e) of Schedule 12 and Condition 12(1)(e) of Schedule 13 with reference to development of a CSCB MCZ CSIMP		
	Condition 13(1)(d)(i) of Schedule 10, Condition 13(1)(d)(i) of Schedule 11, Condition 12(1)(d)(i) of Schedule 12 and Condition 12(1)(d)(i) of Schedule 13 with reference to the Marine Pollution Contingency Plan (within the Project Environmental Management Plan) to minimise impacts of spills and discharges on the marine environment		



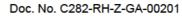
Table 9: Topics agreed, in discussion or not agreed in relation to fish and shellfish ecology

ID	The Applicant Position	The MMO Position	Position Summary
EIA	– Policy and Planning		
1	All relevant plans and policies have been identified in Section 9.4 of ES Chapter 9 Fish and Shellfish Ecology (APP-095) and these have been appropriately considered in the assessment.	Within the MMO RR (RR-053), the MMO has requested for a single document to be provided which identifies the relevant East Inshore and East Offshore Marine Plans and demonstrates how SEP and DEP comply with these. As noted in Section 1.3, the Applicant has submitted at Deadline 1 a Marine Plan Policy Review document (document reference 13.6) which aims to address this matter. Following review of this the MMO anticipates being able to provide an updated position.	In discussion
EIA	– Baseline Environment		
2	The existing survey data is sufficient to inform the assessment.	This was discussed during the Evidence Plan Process as described in Table 5 and ID 1.3.2 of the Seabed ETG Agreement Log which agreed that Project-specific fish and shellfish ecology surveys were not required due to the availability of existing datasets.	Agreed
EIA	– Assessment Methodology		
3	The impact assessment methodologies used for the EIA provide an appropriate approach to assessing potential impacts of the Projects.	This was discussed during the Evidence Plan Process as described in Table 5 which agreed the approach to assessment methodologies.	Agreed
4	The worst case scenario presented in the assessment is appropriate.	Comments received on the approach to defining and presenting the worst-case scenario from the MMO in their Section 42 response were addressed for the ES.	In discussion
		Queries in relation to the worst-case scenario with respect to simultaneous piling and the associated behavioural disturbance impacts using Hawkins (2014) criteria were provided by the MMO in RR-053. The MMO understands that the Applicant	





ID	The Applicant Position	The MMO Position	Position Summary		
		intends to address these through responses to RRs. Following review of these the MMO anticipate being able to provide an updated position.			
5	The receptors included in the assessment are agreed.	The MMO RR (RR-053) requests for the commercial species cockles and brown shrimp to be included in the assessment.	In discussion		
		The MMO understands that the Applicant intends to address these through responses to RRs. Following review of these the MMO anticipate being able to provide an updated position.			
EIA ·	Project-Alone Assessment Conclusions				
6	The conclusions of the assessment of temporary habitat loss / disturbance impacts on herring and sandeel during all phases are agreed.	The MMO generally agree with the Applicant's assessment of minor adverse for impacts on herring from habitat loss/disturbance, however, the MMO will review any additional information submitted for Deadline 1	Agreed		
7	The conclusions of the assessment of underwater noise impacts from piling during construction are agreed.	In the MMO RR (RR-053) queries in relation to underwater noise modelling have been raised. The MMO understands that the Applicant intends to address these through responses to RRs. Following review of these the MMO anticipate being able to provide an updated position.	In discussion		
8	The conclusions of the assessment of all other impacts on fish and shellfish ecology receptors not included above during construction, operation and decommissioning are agreed.	The MMO agree with the non-piling conclusions of the Applicant's assessment on fish and shellfish ecology receptors (that have not been included above during construction, operation and decommissioning),	Agree		
CIA	CIA Conclusions				
9	The conclusions of the assessment of cumulative underwater noise impacts from piling during construction are agreed.	In the MMO RR (RR-053) queries in relation to underwater noise modelling have been raised. The MMO understands that the Applicant intends to address these through responses to RRs.	In discussion		





ID	The Applicant Position	The MMO Position	Position Summary
		Following review of these the MMO anticipate being able to provide an updated position.	
10	The conclusions of the assessment of cumulative non-piling impacts are agreed.	The MMO agree with the non-piling conclusions of the applicants assessment on fish and shellfish ecology receptors (that have not been included above during construction, operation and decommissioning),	Agree
Mitig	gation		
11	Given the impacts of the Projects, the proposed mitigation outlined for fish and shellfish ecology within the <b>Schedule of Mitigation and Mitigation Routemap</b> (APP-282) is appropriate.	The MMO note that the Schedule of Mitigation and Mitigation Routemap contains numerous embedded and additional mitigation. The MMO intends to review and provide comments on this document during early examination.	In discussion
Draf	t DCO		
12	The wording of the following requirements and conditions pertaining to fish and shellfish ecology are appropriate and adequate:	In Discussion – MMO still have concerns with timeframes for post-consent submission for review by the MMO	In discussion
	<ul> <li>Condition 13(1)(c) of Schedule 10, Condition 13(1)(c) of Schedule 11, Condition 12(1)(c) of Schedule 12 and Condition 12(1)(c) of Schedule 13 with reference to development of a Construction Method Statement</li> </ul>		
	Condition 13(1)(h) of Schedule 10, Condition 13(1)(h) of Schedule 11, Condition 12(1)(i) of Schedule 12 and Condition 12(1)(i) of Schedule 13 with reference to a marine mammal mitigation protocol in respect of piling activities		
	<ul> <li>Condition 13(1)(b) of Schedule 10, Condition 13(1)(b) of Schedule 11, Condition 12(1)(b) of Schedule 12 and Condition 12(1)(b) of Schedule 13 with reference to development of a construction programme.</li> </ul>		



Doc. No. C282-RH-Z-GA-00201

ID	The Applicant Position	The MMO Position	Position Summary
Othe	er Matters as Required		
13	As agreed at the marine mammal ETG 3 on the 20 <sup>th</sup> July 2021 Unexploded Ordnance (UXO) clearance will be a separate Marine Licence and not part of DCO submission. However, assessments based on potential worst-case for UXO have been provided for information in the ES chapter.	Agreed at marine mammal ETG 3	Agreed



## 2.3 Marine Mammal Ecology

Classification: Open

Status: Draft

18. A summary of the consultation relating to marine mammal ecology is provided in **Table 10**. The **Marine Mammals ETG Agreement Log** is provided in **Annex 1**.

Table 10: Summary of consultation with the MMO regarding marine mammal ecology

Date	Contact Type	Topic	
Pre-Applicati	Pre-Application		
07/10/2019	Report	Submission of the SEP and DEP <b>Scoping Report</b> (APP-281). The Scoping Report outlined the existing environment, the impacts to be assessed in the ES, data gathering and key aspects of the assessment.	
		A Scoping Opinion was received on the 6 <sup>th</sup> of November 2019.	
03/12/2019	Meeting	Marine Mammals ETG 1: Discussed the current design envelope, baseline information to be used to inform the assessment, the methodology of the digital aerial surveys, proposed impact assessment methodology and the proposed approach to mitigation and monitoring.	
June 2020	Report	Marine mammal ecology method statement presented in advance of ETG 2 to aid discussion and seek agreement of approach to the assessment.	
18/06/2020	Meeting	Marine Mammals ETG 2:	
		ETG attendees were informed that Weybourne was selected as the preferred landfall location following a technical feasibility study.      Preliminary regulate from the digital period curvey data were presented.	
		Preliminary results from the digital aerial survey data were presented.  Approach to undervister poice modelling was presented.	
		Approach to underwater noise modelling was presented     Habitats Regulations Assessment (HRA) screening discussed	
		Data sources to be used in the assessment presented and discussed.	
10/06/2021	Written submission	MMO response to Section 42 consultation on PEIR. Appendix 4 of the Consultation Report (APP-033).	
20/07/2021	Meeting	Marine Mammals ETG 3:	
		<ul> <li>Discussions focussed on stakeholder comments received on the PEIR with a view to agreeing a way to address them where relevant.</li> <li>Discussions around new data sources to be used in the assessment also took place.</li> </ul>	
		The proposed approach to drafting of the Draft MMMP (APP-288) and the In-Principle SIP for the SNS SAC (APP-290) was also discussed	
14/02/2022	Meeting	Marine Mammals ETG 4:	
		An overview of the planned marine mammals ES chapter and HRA updates was provided.	
		Brief discussion around progress on the development of the Draft MMMP (APP-288) and In-Principle SIP for the SNS SAC (APP-290) which were sent to the ETG for review with comments being addressed for the final application versions (see Table 15).	
Post-Application			

Page 20 til 55



Doc. No. C282-RH-Z-GA-00201

Rev. A



Date	Contact Type	Topic
September to present	Meeting	Continuation of the regular monthly meeting described above. At the meeting on 12/01/2023 this regular slot was used to discuss the MMO's RR comments on the DCO/DMLs and also to run through the draft SoCG.

Page 29 of 93
Classification: Open Status: Draft



Table 11: Topics agreed, in discussion or not agreed in relation to marine mammal ecology

	able 11: Topics agreed, in discussion or not agreed in relation to marine mammal ecology				
ID	The Applicant Position	The MMO Position	Position Summary		
EIA	– Policy and Planning				
1	All relevant plans and policies have been identified in Section 10.4 of ES Chapter 10 Marine Mammal Ecology (APP-096) and these have been appropriately considered in the assessment.	Within the MMO RR (RR-053), the MMO has requested for a single document to be provided which identifies the relevant East Inshore and East Offshore Marine Plans and demonstrates how SEP and DEP comply with these. As noted in <b>Section 1.3</b> , the Applicant has submitted at Deadline 1 a <b>Marine Plan Policy Review</b> document (document reference 13.6) which aims to address this matter. Following review of this the MMO anticipates being able to provide an updated position.	In discussion		
EIA	Baseline Environment				
2	Existing and Project specific survey data collected is sufficient to inform the assessment.	This was discussed during the Evidence Plan Process as described in Table 10 which agreed the approach to survey data collection.	Agreed		
EIA	- Assessment Methodology				
3	The impact assessment methodologies used for the EIA provide an appropriate approach to assessing potential impacts of the Projects.	This was discussed during the Evidence Plan Process as described in Table 10 which agreed the approach to assessment methodologies.	Agreed		
4	The worst case scenario presented in the assessment is appropriate.	Comments received on the approach to defining and presenting the worst-case scenario from the MMO in their Section 42 response were addressed for the ES.	Agreed		
EIA	EIA – Project-Alone Assessment Conclusions				
5	The conclusions of the assessment of underwater noise impacts from piling during construction are agreed.	In the MMO RR (RR-053) queries in relation to underwater noise modelling have been raised. The MMO understands that the Applicant intends to address these through responses to RRs. Following review of these the MMO anticipate being able to provide an updated position.	In discussion		





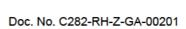
ID	The Applicant Position	The MMO Position	Position Summary
6	The conclusions of the assessment of non-piling impacts during construction, operation and decommissioning are agreed.	The MMO agree with the non-piling conclusions of the Applicant's assessment on fish and shellfish ecology receptors (that have not been included above during construction, operation and decommissioning),	Agreed
CIA	Conclusions		
7	The conclusions of the assessment of cumulative underwater noise impacts from piling during construction are agreed.	The MMO queried in its RR (RR- the lack of justification for screening out Permanent Threshold Shift and Temporary Threshold Shift from the Cumulative Impact Assessment	In discussion
8	The conclusions of the assessment of cumulative non-piling impacts are agreed.	The MMO agree with the non-piling conclusions of the Applicant's assessment on fish and shellfish ecology receptors (that have not been included above during construction, operation and decommissioning),	Agree
HRA	Screening		
9	The marine mammal SACs and effects screened in for assessment are appropriate	This was discussed during the Evidence Plan Process as described in Table 10 which agreed.	Agreed
RIA	A – Project-Alone Assessment Conclusions		
10	The conclusions of the assessment of impacts for construction, operation and decommissioning are agreed.	The MMO defer to Natural England on the RIAA however will maintain a watching brief on any HRA matters related to the DMLs.	N/A
RIA	A In-Combination Assessment Conclusions		
11	The conclusions of the assessment of cumulative impacts are agreed.	The MMO defer to Natural England on the RIAA however will maintain a watching brief on any HRA matters related to the DMLs.	N/A
Mitig	gation and Monitoring	·	
12	Given the impacts of the Projects, the proposed mitigation outlined for marine mammal ecology within the Schedule of Mitigation and Mitigation Routemap (APP-282) is appropriate.	The MMO note that the Schedule of Mitigation and Mitigation Routemap contains numerous embedded and additional mitigation. The MMO intends to review and	In discussion





ID	The Applicant Position	The MMO Position	Position Summary
		provide comments on this document during early examination.	
Draf	DCO		
13	The wording of the following requirements and conditions pertaining to marine mammal ecology are appropriate and adequate:	In Discussion – MMO still have concerns with timeframes for post-consent submission for review by the MMO	In discussion
	<ul> <li>Condition 13(1)(c) of Schedule 10, Condition 13(1)(c) of Schedule 11, Condition 12(1)(c) of Schedule 12 and Condition 12(1)(c) of Schedule 13 with reference to development of a Construction Method Statement</li> </ul>		
	<ul> <li>Condition 13(1)(h) of Schedule 10, Condition 13(1)(h) of Schedule 11, Condition 12(1)(i) of Schedule 12 and Condition 12(1)(i) of Schedule 13 with reference to a marine mammal mitigation protocol in respect of piling activities</li> </ul>		
	<ul> <li>Condition 14 of Schedule 10, Condition 14 of Schedule 11, Condition 13 of Schedule 12 and Condition 13 of Schedule 13 with reference to a SIP for the SNS SAC</li> </ul>		
	<ul> <li>Condition 13(1)(b) of Schedule 10, Condition 13(1)(b) of Schedule 11,</li> <li>Condition 12(1)(b) of Schedule 12 and Condition 12(1)(b) of Schedule 13 with reference to development of a construction programme.</li> </ul>		
	<ul> <li>Condition 19 of Schedule 10, Condition 19 of Schedule 11, Condition 18 of Schedule 12 and Condition 18 of Schedule 13 with reference to the development of a construction monitoring plan</li> </ul>		
	<ul> <li>Condition 18 of Schedule 10, Condition 18 of Schedule 11, Condition 17 of Schedule 12 and Condition 17 of Schedule 13 with reference to pre-construction marine mammal monitoring</li> </ul>		
	<ul> <li>Condition 20 of Schedule 10, Condition 20 of Schedule 11, Condition 19 of Schedule 12 and Condition 19 of Schedule 13 with reference to post-construction marine mammals monitoring</li> </ul>		

Page 32 of 93





ID	The Applicant Position	The MMO Position	Position Summary
Othe	er Matters as Required		
14	As agreed at the marine mammal ETG 3 on the 20 <sup>th</sup> July 2021 UXO clearance will be a separate Marine Licence and not part of DCO submission. However, assessments based on potential worst-case for UXO have been provided for information in the ES, RIAA, and draft MMMP for UXO.	Agreed at marine mammal ETG 3	Agreed



## 2.4 Stage 1 CSCB MCZA and In-Principle CSCB MCZ MEEB Plan

- 19. The offshore export cable corridor passes through the CSCB MCZ. It is therefore possible that Project activities could be capable of significantly affecting the protected features of the MCZ. Therefore, a **Stage 1 CSCB MCZ Assessment** (APP-077) was undertaken which concludes that the conservation objective of maintaining the protected features of the CSCB MCZ in a favourable condition or restoring them to a favourable condition will not be hindered by the construction, operation and decommissioning phases of SEP and DEP alone or cumulatively with any other plan, project or activity. However, in light of consultation from stakeholders, the Applicant has provided a Stage 2 assessment (see the MCAA Derogation Provision of Evidence (APP-082) and the In-Principle CSCB MCZ MEEB Plan (APP-083)), on a precautionary and without prejudice basis to enable consultation on Stage 2 to be undertaken pre-application and during DCO Examination, should it be required in the consent determination process.
- 20. A summary of the consultation relating to Stage 1 MCZ Assessment and MEEB is provided in **Table 12**. Consultation was initially undertaken through the Seabed ETG prior to a dedicated MEEB ETG (consisting of the same members) being formed in October 2021. Annex B of the **In-Principle CSCB MCZ MEEB Plan** (APP-083) provides a detailed record of the consultation undertaken with regard to MEEB.
- 21. If MEEB is deemed to be required by the Secretary of State, the planting of a native oyster bed within the CSCB MCZ would be progressed as the preferred MEEB. Table 7.1 of the In-Principle CSCB MCZ MEEB Plan (APP-083) provides a review of potential MEEB indicating measures which would be reviewed, if required, as alternatives to the preferred measure.
- 22. Individual SoCG tables for each alternative measure have not been provided. Details of consultation which led to the selection of native oyster bed planting as the preferred measure are provided in **Table 12** below and Annex B of the **In-Principle CSCB MCZ MEEB Plan** (APP-083). The **MEEB ETG Agreement Log** is provided in **Annex 1**.
- Additionally, in light of the emerging Offshore Wind Environmental Improvement 23. Package (OWEIP) and Marine Recovery Fund (MRF), the Applicant recognises that a viable strategic compensation / MEEB funding mechanism may become available within the necessary timescales for SEP and DEP and therefore could be relied upon to discharge its potential derogation requirements. To ensure this option is available to SEP and DEP, the Applicant has included wording within Annex D of the In-Principle CSCB MCZ MEEB Plan (APP-083) for a contribution to be made to a Strategic Compensation Fund wholly or partly in place of the Applicant's proposed MEEB or as an adaptive management measure. The term 'Strategic Compensation Fund' refers to any fund established by Defra or a Government body for the purpose of implementing strategic compensation measures. This, therefore, includes the MRF but also seeks to capture any other strategic compensation funding mechanism that might also become available within the timeframe that compensation measures would be delivered for SEP and DEP. A detailed explanation of the draft DCO wording covering strategic delivery of compensation via a fund is provided in Section 4.4 of the Strategic and Collaborative Approaches to Compensation and MEEB (APP-084) document.

Doc. No. C282-RH-Z-GA-00201



Table 12: Summary of consultation with the MMO regarding Stage 1 CSCB MCZ Assessment and MEEB

Date	Contact Type	Topic		
Pre-Applicati	Pre-Application Pre-Application			
02/06/2020	Meeting	Seabed ETG 2: MCZ assessment screening results were presented and discussed (see Appendix 1 - Screening Report (APP-078) of the Stage 1 CSCB MCZ Assessment (APP-077).		
July 2020	Report	Consultation on ES Appendix 6.3 Sedimentary Processes in the Cromer Shoal Chalk Beds MCZ (APP-182) was undertaken to inform the approach to assessment within the MCZ. This appendix, alongside ES Appendix 6.4 Sheringham Shoal Nearshore Cable Route – British Geological Survey Shallow Geological Assessment (APP-183), provides a detailed analysis of the geology and transport processes in the CSCB MCZ which fed into ES Chapter 6 MGOPP (APP-092) and the Stage 1 CSCB MCZ Assessment (APP-077).		
March 2021	Report	Draft Outline In-Principle MEEB Plan: The Applicant shared for consultation this outline document which set out the legislative and policy context for MEEB and provided an initial review of potential MEEB.		
10/06/2021	Written submission	MMO response to Section 42 consultation on PEIR. Appendix 4 of the Consultation Report (APP-033).		
16/08/2021	Meeting	Seabed ETG 4: Discussions focussed on stakeholder comments received on the Stage 1 CSCB MCZ assessment submitted at PEIR with a view to agreeing a way to address them where relevant.		
07/09/2021	Meeting	Separate stakeholder meetings to discuss MEEB were held due to an inability to align the diaries of ETG members in summer 2021. This meeting with the MMO enabled discussions on the MEEB options review process and the need to ensure enforceability of the measure(s) taken forward.		
September 2021	Report	Draft In-Principle MEEB Plan version 1: Based on stakeholder feedback on the above, further refinement of the MEEB measures proposed was undertaken with additional detail included for measures deemed by stakeholders to be most suitable.		
01/10/2021	Meeting	MEEB ETG 1: Discussed comments on the Draft In-Principle MEEB Plan version 1, including the perceived merit in the suite of proposed measures with a steer towards those which should be taken forward as preferred measures pending further feasibility studies.		
06/04/2022	Report	The Applicant consulted on proposals to include an additional temporary works area buffer zone to its offshore Order Limits. Revised Order Limits and Temporary Works Area, consisted of the following changes:		
		A 750m buffer either side of the export and interlink cable corridors; and		
		A 200m extension buffer to the SEP and DEP wind farm sites.		
		To understand any potential impacts associated with these changes, the Applicant published an Offshore Temporary Works Order Limits Environmental Report (Royal HaskoningDHV, 2022). The report summarised the proposed changes and considered any potential impacts to the Environmental Impact Assessment (EIA) for SEP and DEP associated with the inclusion of the offshore works area.		

Doc. No. C282-RH-Z-GA-00201 Rev. A



Date	Contact Type	Topic	
		The report identified some minor changes to the initial assessment presented in the previous consultation held between 29 April 2021 and 10 June 2021 on the Preliminary Environmental Information Report (PEIR). The Applicant therefore undertook a targeted consultation with statutory offshore consultees between 6 April and 18 May 2022 to receive feedback on these proposed changes prior to submission of the DCO application.	
		The MMO confirmed in a response on 24/06/2022 that they had no objections to the extension of the Order Limits to include the temporary works area.	
December 2021	Report	Draft In-Principle MEEB Plan version 2: Based on stakeholder feedback on version 1 and at ETG 1, further refinement of the MEEB measures proposed was undertaken with additional detail included for measures deemed by stakeholders to be most suitable.	
21/02/2022	Meeting	MEEB ETG 2: The following matters were discussed:	
		<ul> <li>Most recent updates to the MEEB Plan noting that the planting of native oyster bed within the CSCB MCZ is the Applicant's preferred measured and was generally supported by stakeholders.</li> </ul>	
		<ul> <li>Site selection, scale, ratios, deployment, monitoring and adaptive management with respect to native oyster restoration.</li> </ul>	
		<ul> <li>Alternative MEEB if native oyster bed planting within the MCZ is deemed unfeasible.</li> </ul>	
		<ul> <li>The proposed approach to delivering MEEB post consent (if required).</li> </ul>	
Post-Applicat	Post-Application		
September to present	Meeting	Continuation of the regular monthly meeting described above. At the meeting on 12/01/2023 this regular slot was used to discuss the MMO's RR comments on the DCO/DMLs and also to run through the draft SoCG.	

- 24. The SoCG **Table 14** for the MEEB native oyster bed planting in the CSCB MCZ, contains the following areas for agreement:
  - Efficacy of MEEB
  - · Site selection, spatial scale and deployment
  - Timescale for delivery
  - Monitoring, maintenance and adaptive management
  - Securing consents and agreements
  - DCO wording



Table 13: Topics agreed, in discussion or not agreed in relation to the Stage 1 CSCB MCZ Assessment

ID	The Applicant Position	The MMO Position	Position Summary				
Pol	icy and Planning						
1	All relevant plans and policies have been identified in Section 2 of the Stage 1 CSCB MCZ Assessment (APP-077) and these have been appropriately considered in the assessment.	Within the MMO RR (RR-053), the MMO has requested for a single document to be provided which identifies the relevant East Inshore and East Offshore Marine Plans and demonstrates how SEP and DEP comply with these. As noted in Section 1.3, the Applicant has submitted at Deadline 1 a Marine Plan Policy Review document (document reference 13.6) which aims to address this matter. Following review of this the MMO anticipates being able to provide an updated position.	In discussion				
Bas	seline Environment						
2	Existing and Project specific survey data collected is sufficient to inform the assessment.	This was discussed during the Evidence Plan Process as described in Table 13 which agreed the approach to survey data collection.	Agreed				
Ass	sessment Methodology						
3	The impact assessment methodologies used provide an appropriate approach to assessing potential impacts of the Projects.	This was discussed during the Evidence Plan Process as described in Table 13 which agreed the approach to assessment methodologies.	Agreed				
4	The worst case scenario presented in the assessment is appropriate.	Comments received on the approach to defining and presenting the worst-case scenario from the MMO in their Section 42 response were addressed for the DCO application submission.	Agreed				
Pro	ject-Alone Assessment Conclusions						
5	The conclusions of the assessment of impacts for construction, operation and decommissioning are agreed.  The MMO defer to Natural England on the MCZ assessment conclusions, however will maintain a watching brief on any MCZ matters related to the DMLs.						
Cui	mulative Effects Conclusions						



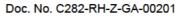


ID	The Applicant Position	The MMO Position	Position Summary
6	The conclusions of the assessment of cumulative effects are agreed.	The MMO will provide comments for future deadlines	In discussion
Mit	igation and Monitoring		
7	Given the impacts of the Projects, the proposed mitigation described in Table 5-3 of the <b>Stage 1 CSCB MCZ Assessment</b> (APP-077) is appropriate.	The MMO will provide comments for future deadlines	In discussion
Dra	ft DCO		
8	The wording of the following requirements and conditions pertaining to the Stage 1 CSCB MCZ Assessment are appropriate and adequate:	In Discussion – MMO still have concerns with timeframes for post-consent submission for review by the MMO	In discussion
	<ul> <li>Condition 13(1)(c) of Schedule 10, Condition 13(1)(c) of Schedule 11, Condition 12(1)(c) of Schedule 12 and Condition 12(1)(c) of Schedule 13 with reference to development of a Construction Method Statement.</li> </ul>		
	<ul> <li>Condition 13(1)(b) of Schedule 10, Condition 13(1)(b) of Schedule 11, Condition 12(1)(b) of Schedule 12 and Condition 12(1)(b) of Schedule 13 with reference to development of a construction programme.</li> </ul>		
	<ul> <li>Condition 19 of Schedule 10, Condition 19 of Schedule 11, Condition 18 of Schedule 12 and Condition 18 of Schedule 13 with reference to the development of a construction monitoring plan.</li> </ul>		
	<ul> <li>Condition 12(1)(e) of Schedule 12 and Condition 12(1)(e) of Schedule 13 with reference to development of a CSCB MCZ CSIMP.</li> </ul>		
Oth	ner Matters as Required		
9			



Table 14: Topics agreed, in discussion or not agreed in relation to MEEB – planting of native oyster bed in the CSCB MCZ

Iau	able 14. Topics agreed, in discussion or not agreed in relation to MEEB – planting of native dyster bed in the CSCB MCZ								
ID	The Applicant Position	The MMO Position	Position Summary						
Effi	cacy of MEEB								
1	The MEEB has merit.	The MMO defers to Natural England on technical MEEB	N/A						
	The Applicant has demonstrated that the MEEB has merit through the In-Principle CSCB MCZ MEEB Plan (APP-083).	matters							
2	If it is required, and successfully delivered, the MEEB will compensate for the long term loss of habitat from the installation of external cable protection across an up to 1,800m² area of subtidal mixed sediments.	The MMO defers to Natural England on technical MEEB matters	N/A						
3	Cable protection locations will be confined to broadscale habitats and avoid sensitive benthic features such as Annex I reef within the MCZ (see the CSCB MCZ CSIMP (APP-291)). Therefore, the MEEB afforded by the planting of native oyster bed would provide an enhanced ecological function to that being lost.	The MMO defers to Natural England on technical MEEB matters	N/A						
Site	e selection, spatial scale and deployment								
4	The desk-based site selection exercise undergone to identify the 1km <sup>2</sup> initial restoration site search area (Figure 8.1 of APP-083) is robust and has resulted in the identification of an appropriate initial search area. The site selection process is described in Annex C of the In-Principle CSCB MCZ MEEB Plan (APP-083).	The MMO defers to Natural England on technical MEEB matters	N/A						
5	The phased deployment approach described in section 8.4.4 of the In- Principle CSCB MCZ MEEB Plan (APP-083) is appropriate.	The MMO defers to Natural England on technical MEEB matters	N/A						
6	A 10,000m <sup>2</sup> restoration area is an appropriately targeted spatial scale to enable a self-sustaining reef.	The MMO defers to Natural England on technical MEEB matters	N/A						
Tin	nescale for delivery								
7	The indicative timeline in Table 8.2 of the In-Principle CSCB MCZ MEEB Plan (APP-083) is appropriate.	The MMO defers to Natural England on technical MEEB matters	N/A						





ID	The Applicant Position	The MMO Position	Position Summary					
Мо	nitoring, maintenance and adaptive management							
8	The information presented in section 8.5.1 of the In-Principle CSCB MCZ MEEB Plan (APP-083) relating to monitoring is appropriate.	The MMO defers to Natural England on technical MEEB matters	N/A					
9	The information presented in section 8.5.2 of the In-Principle CSCB MCZ MEEB Plan (APP-083) relating to adaptive management is appropriate.	The MMO defers to Natural England on technical MEEB matters	N/A					
10	The information presented in section 8.5.3 of the In-Principle CSCB MCZ MEEB Plan (APP-083) relating to management measures is appropriate.	The MMO defers to Natural England on technical MEEB matters	N/A					
Sec	Securing consents and agreements							
11	It is not anticipated that a sea bed lease from The Crown Estate will be required for restoring a designated site feature. If MEEB is deemed to be required by the SoS, a marine licence exemption or, if required, marine licence application to the MMO for the deployment of cultch would be made post consent.  Appendix 4 Assessment of Potential Impacts on Cromer Shoal Chalk Beds Marine Conservation Zone Features from Planting of Native Oyster Beds (APP-081) of the Stage 1 CSCB MCZA (APP-077) provides an assessment of the potential risk of the MEEB Implementation and Monitoring Plan hindering the conservation objectives of the existing features of the CSCB MCZ and concludes that it would not.	The onus is on the Applicant to determine if a marine licence is required for an activity, or if they are satisfied that it fits within the exemptions within MaCAA (2009). If a marine licence is required, the MMO would aim to make a decision on most applications within 13 weeks of an application being validated. However, each application is different and some applications will take longer than this, while others will take less time.  The MMO defers to Natural England on Stage 1 CSCB MCZ conclusions.	Agree					
DC	O wording							
12	The Draft DCO wording provided in Annex D of the In-Principle CSCB MCZ MEEB Plan (APP-083) is appropriate and adequate.	The MMO intends to provide comments on the draft DCO wording provided in Annex D of the In-Principle CSCB MCZ MEEB Plan (APP-083) at Deadline 1.	In discussion					

#### 2.5 Draft, Outline and In-Principle DCO Documents

- 25. A summary of the consultation relating to the following draft, outline and in-principle DCO documents is provided in **Table 15**:
  - Draft MMMP (APP-288)
  - In-Principle Site Integrity Plan for the SNS SAC (APP-290)
  - Offshore In Principle Monitoring Plan (APP-289)
  - Outline Project Environmental Management Plan (APP-297)
  - Outline Offshore Operations and Maintenance Plan (APP-296)
  - Outline CSCB MCZ CSIMP (APP-291)
  - Disposal Site Characterisation Report (APP-300)
- The matters for agreement in relation to the relevant outline plans are provided in Table 16. It should be noted that these agreements are in relation to technical matters only. DCO matters relating to these plans e.g. approval periods, are drawn out in Table 4.

Table 15: Summary of consultation with the MMO regarding draft, outline and in-principle DCO documents

Date	Contact Type	Topic							
Pre-Applicati	Pre-Application								
02/06/2020	Meeting	Seabed ETG 2: Matters which led to the development of the Outline CSCB MCZ CSIMP were discussed at this meeting e.g. external cable protection decommissioning considerations.							
20/07/2021	Meeting	Marine Mammals ETG 3: The proposed approach to drafting of the Draft MMMP and the In-Principle SIP for the SNS SAC was discussed							
16/08/2021	Meeting	Seabed ETG 4: Discussions focussed on stakeholder comments received on the PEIR some of which were relevant to development of the Outline CSCB MCZ CSIMP Offshore In Principle Monitoring Plan and Disposal Site Characterisation Report.							
14/02/2022	Meeting	Marine Mammals ETG 4: Brief discussion around progress on the development of the <b>Draft MMMP</b> and <b>In-Principle SIP for the SNS SAC</b> which were sent to the ETG for review with comments being addressed for the final application versions.							
10/06/2021	Written submission	MMO response to Section 42 consultation on PEIR (Appendix 4 of the Consultation Report (APP-033)) provided comments of relevance to draft, outline and in-principle DCO documents.							
01/02/2022	Report	Draft versions of the Draft MMMP and In-Principle SIP for the SNS SAC were shared with the marine mammals ETG for pre-application consultation. Comments received and the Applicant's responses are presented within the versions submitted with the DCO application.							
03/02/2022	Report	A draft version of the <b>Outline CSCB MCZ CSIMP</b> was shared for pre- application consultation. Comments received and the Applicant's responses are presented within the version submitted with the DCO application.							
Post-Applica	tion								



Draft Statement of Common Ground: MMO

Doc. No. C282-RH-Z-GA-00201

Date	Contact Type	Topic
September to present	Meeting	Continuation of the regular monthly meeting described above. At the meeting on 12/01/2023 this regular slot was used to discuss the MMO's RR comments on the DCO/DMLs and also to run through the draft SoCG.



Table 16: Topics agreed, in discussion or not agreed in relation to draft, outline and in-principle DCO documents

ID	The Applicant Position	The MMO Position	Position Summary
1	The Draft MMMP (APP-288) is adequate and appropriate.	Following submission of the MMO's written representation at Deadline 1, the MMO will be able to provide an updated position with respect to this outline plan.	In discussion
2	The In-Principle Site Integrity Plan for the SNS SAC (APP-290) is adequate and appropriate.	The MMO defers to Natural England on mitigation matters in relation to Habitats regulation assessment, and defers to Natural England at this stage for what should be included within the Outline SIP document.  Within the MMO RR (RR-053), the MMO suggested specific wording for a new SIP condition within the DML.	N/A
3	The Offshore In Principle Monitoring Plan (APP-289) is adequate and appropriate.	Following submission of the MMO's written representation at Deadline 1, the MMO will be able to provide an updated position with respect to this outline plan.	In discussion
4	The Outline Project Environmental Management Plan (APP-297) is adequate and appropriate.	Following submission of the MMO's written representation at Deadline 1, the MMO will be able to provide an updated position with respect to this outline plan.	In discussion
5	The Outline Offshore Operations and Maintenance Plan (APP-296) is adequate and appropriate.	Following submission of the MMO's written representation at Deadline 1, the MMO will be able to provide an updated position with respect to this outline plan.	In discussion
6	The CSCB MCZ CSIMP (APP-291) is adequate and appropriate.	Following submission of the MMO's written representation at Deadline 1, the MMO will be able to provide an updated position with respect to this outline plan.	In discussion
7	The Disposal Site Characterisation Report (APP-300) is adequate and appropriate.  Regarding the requirement for contaminants analysis to be undertaken by an MMO accredited lab, see ID 3 of Table 7.	Following submission of the MMO's written representation at Deadline 1, the MMO will be able to provide an updated position with respect to this outline plan.	In discussion

Doc. No. C282-RH-Z-GA-00201



#### **Signatures** 3

Classification: Open

The above draft Statement of Common Ground is agreed between Equinor New 27. Energy Limited and the MMO on the day specified below.

Rev. A

Signed:		
Print Name:	Nicola Wilkinson	
Job Title:	Marine Licensing Case Officer	
Date:	15/02/2023	
Duly authori	sed for and on behalf of the MMO	
Signed:		
Print Name:		
Job Title:		

Page 44 of 93 Status: Draft



Doc. No. C282-RH-Z-GA-00201

Rev. A

#### References

Department for Communities and Local Government (2015) Planning Act 2008: Guidance for the examination of applications for development consent. [Online]

Royal HaskoningDHV (2022). Offshore Temporary Works Order Limits Environmental Report.

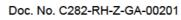
Classification: Open Status: Draft



### Annex 1

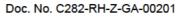
## **Seabed ETG Agreement Log**

ID	Agreement	Natural England	ММО	Cefas	The Wildlife Trusts	EIFCA	Annex reference	Notes		
1	ETG1 30 <sup>th</sup> October 2019									
Agreen	Agreement of baseline status									
1.1	Marine Geology, Oceanography	and Physica	l Processes							
1.1.1	Agreement that the baseline should describe tidal currents, waves and bedload sediment	Agreed (30/10/19)	Agreed (30/10/19)	Agreed (30/10/19)	Agreed (30/10/19)	-		As described in the Scoping Report and ETG meeting slides. Bedload sediment and transport within the		
	and transport, and suspended sediment							Cromer Shoal Chalk Beds MCZ is of particular interest to understand the distribution, depth and persistence/transience of sediment veneers overlying chalk bedrock.		
1.1.2	Agreement on the relevance, appropriateness and sufficiency of proposed baseline data sources (including both site specific and contextual data) as defined in the Method Statement	-	-	-	-	-		Method Statement shared with the ETG in advance of the second ETG meeting, along with a report on Sedimentary Processes in the Cromer Shoals Chalk Beds MCZ (PB8164-RHD-ZZ-XX-RP-Z-0001).  Agreement provisional on review of project survey data, including geophysical and benthic survey results.		
1.1.3	Agreement on the survey scope and methods for the export cable corridor geophysical survey	-	-	•	-	-		Survey scope documents shared with MMO and NE on 11 <sup>th</sup> September 2019.		



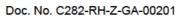


ID	Agreement	Natural England	ММО	Cefas	The Wildlife Trusts	EIFCA	Annex reference	Notes
1.1.4	Agreement on the adequacy of the export cable corridor geophysical survey results to describe seabed type, shallow geology, bathymetry and seabed features/anomalies	Agreed – See note (02/06/20)	Agreed – See note (02/06/20)	Agreed – See note (02/06/20)	Agreed – See note (02/06/20)	-		Survey report has been shared with ETG members and results summarised in report on Sedimentary Processes in the Cromer Shoals Chalk Beds MCZ and in ETG2 presentation.  The ETG agrees that the export cable corridor geophysical survey results are adequate, but need to review the benthic survey results separately.
1.1.5	Agreement on the survey scope and methods for the array and interconnector cable corridors geophysical survey	-	-	-	-	-		
1.1.6	Agreement on the adequacy of the array and interconnector cable corridors geophysical survey results to describe seabed type, shallow geology, bathymetry and seabed features/anomalies	-	-	-	-	-		Awaiting geophysical survey report which will be shared with ETG members.
1.1.7	Agreement on the survey scope and methods for the targeted benthic survey (from a marine physical processes perspective)	-	-	-	-	-		An outline scope of work has been shared with the Natural England, MMO and Cefas. A detailed benthic survey design will be shared with the ETG on 22 <sup>nd</sup> July 2020 for approval in advance of survey mobilisation.
1.1.8	Agreement on the adequacy of the targeted benthic survey results to describe seabed type and seabed features/anomalies (from a	-	-	ı	ı	-		Awaiting results. Survey expected to be completed by the end of August 2020, but full reporting will be later and will be shared with the ETG when available.



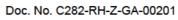


ID	Agreement	Natural England	ММО	Cefas	The Wildlife Trusts	EIFCA	Annex reference	Notes
	marine physical processes perspective)							
1.1.9	Agreement on the requirement for pre-application geotechnical investigations to understand the feasibility of cable installation within the MCZ	Agreed – See note (02/06/20)	Agreed – See note (02/06/20)	Agreed – See note (02/06/20)	Agreed – See note (02/06/20)	-		It was agreed that the onus is on the Applicant to determine whether or not there is enough evidence to inform cable installation and provide a realistic figure for the amount of cable protection that may be required (including within MCZ). This evidence should be presented in a cable installation/trenching report (i.e. CSIP/PTA or similar).
1.1.10	Agreement on the adequacy of the Marine Geology, Oceanography and Physical Processes baseline description	-	-	-	-	-		The full baseline description will be shared at PEI submission. Results of the geophysical and benthic surveys will be made available to the ETG.  The ETG would expect post-construction surveys for Dudgeon and Sheringham Shoal OWFs and existing MetOcean data will also be used in this analysis.
1.2	Benthic Ecology							
1.2.1	Agreement that the baseline should describe all subtidal and intertidal habitats and species with potential to be impacted by the projects with a focus on the MCZ and any other particularly sensitive receptors identified.	Agreed (30/10/19)	Agreed (30/10/19)	Agreed (30/10/19)	Agreed (30/10/19)	-		As described in the Scoping Report and ETG meeting slides.  Designated features within the Cromer Shoal Chalk Beds MCZ are of particular interest, with a focus on the distribution and nature of any chalk areas (either at the surface or shallow subsurface). Annex I habitats and areas that might be important for e.g. herring and sandeel (see below) are also of interest.



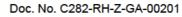


ID	Agreement	Natural England	ММО	Cefas	The Wildlife Trusts	EIFCA	Annex reference	Notes
1.2.2	Agreement on the relevance, appropriateness and sufficiency of proposed baseline data sources (including both site specific and contextual data)	-	-	-	-	-		As described in the Scoping Report and ETG meeting slides. Includes reference to other surveys in the area including from Sheringham Shoal, Dudgeon, Hornsea Three, and MCZ surveys.
1.2.3	Agreement on the survey scope and methods for the targeted benthic survey	-	-	-	-	-		An outline scope of work has been shared. A detailed benthic survey design will be shared with the ETG on 22nd July 2020 for approval in advance of survey mobilisation.
1.2.4	Agreement on the adequacy of the geophysical survey results and targeted benthic survey results to describe benthic ecology	-	-	-	-	-		Results will be shared with ETG.
1.2.5	Agreement of adequacy of benthic ecology baseline description	-	-	-	-	-		
1.3	Fish and Shellfish Ecology							
1.3.1	Agreement that the baseline should describe the fish and shellfish community in the project area, including species of commercial importance, spawning and nursery areas, feeding grounds, migration routes and overwintering areas for crustaceans	Agreed (30/10/19)	Agreed (30/10/19)	Agreed (30/10/19)	Agreed (30/10/19)	-		As described in the Scoping Report, Scoping Opinion and ETG meeting slides.



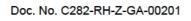


ID	Agreement	Natural England	ММО	Cefas	The Wildlife Trusts	EIFCA	Annex reference	Notes
1.3.2	Provisional agreement on the relevance, appropriateness and sufficiency of proposed baseline data sources	Agreed (30/10/19)	Agreed (30/10/19)	Agreed (30/10/19)	Agreed (30/10/19)	-		As described in the Scoping Report, Scoping Opinion and ETG meeting slides.  New fish characterisation surveys are not necessary as the sources of data proposed to inform the desk-based assessment will be adequate.  Assessment of herring potential spawning habitat and sandeel habitat will use MarineSpace method (published 2013).
1.3.3	Agreement of adequacy of fish and shellfish ecology baseline description	-	-	-	-	-		
2	ETG2 2 <sup>nd</sup> June 2020							
Agreer	nent of assessment methodology							
2.1	Marine Geology, Oceanography	and Physica	l Processes					
2.1.1	Agreement of potential impacts to be assessed and those scoped out	Agreed (18/11/19)	Agreed (18/11/19)	Agreed (18/11/19)	Agreed (18/11/19)	-		As described in the Scoping Report and Scoping Opinion.  To include assessment of effects on seabed features, including likely significant effects of changes to hydrodynamic and sedimentary processes on designated features of the Cromer Shoal Chalk Beds MCZ, Greater Wash SPA and any other designated sites within the zone of influence.
2.1.2	Agreement that the expert judgement method (without the need for detailed	-	-	-	-	-		As described in the Scoping Report and ETG meeting slides.





ID	Agreement	Natural England	ММО	Cefas	The Wildlife Trusts	EIFCA	Annex reference	Notes
	numerical modelling) proposed for the Marine Geology, Oceanography and Physical Processes PEI/ES							Assessed via conceptual model using existing resources, including the data collected for the Sheringham and Dudgeon projects. No numeral modelling required.
	for Dudgeon, Sheringham Shoal and cumulative impacts is appropriate and proportionate							ETG members note that the existing modelling being proposed to be used was conducted prior to construction but as both projects are now constructed, they question whether this modelling is fit for purpose.
								The ETG would expect that the use of the previous modelling is supported by post construction surveys and will provide further comment on the adequacy of this approach once the method statement has been updated to reflect this.
2.1.3	Agreement that the methods for identifying the worst-case scenarios are appropriate and that the worst-case scenarios presented in the Method Statement are comprehensive and identify the elements of the project that will form the	Agreed (02/06/20)	Agreed (02/06/20)	Agreed (02/06/20)	Agreed (02/06/20)	-		No objections in the ETG meeting or in written responses.  However, GBS foundations are now in the project envelope and the Method Statement will be updated accordingly.  Furthermore, Natural England pointed out
	worst-case scenarios for Marine Geology, Oceanography and Physical Processes							that several wind farms have recently committed to not using jack-up barges for installation due to the impact that this method has on the seabed. Natural England would therefore recommend reconsidering their use at an early stage for all projects. The Applicant understands that this comment was made in relation to the



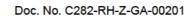


ID Agreement **Natural** MMO Cefas The **EIFCA** Annex Notes **England** Wildlife reference Trusts export cable corridor only, and only within the MCZ. Agreement that a combined No objections in the ETG meeting or in 2.1.4 Agreed Agreed Agreed Agreed (02/06/20)(02/06/20)(02/06/20)(02/06/20)approach of 1.) effects (where written responses. they are manifest as impacts on other receptors) and 2.) impacts (where they are defined as directly affecting receptors which possess their own intrinsic morphological value) is acceptable 2.1.5 Agreement on the list of List of other plans, projects and activities provided in the draft Method Statement. projects and impacts for inclusion in the cumulative Natural England recommend that TIER 5 impact assessment projects should be included if a PEIR has been undertaken. This has been done for Norfolk Vanguard, Norfolk Boreas and Hornsea Project Three. Final list of other plans, projects and activities will be included in PEIR. 2.2 Benthic Ecology 2.2.1 As described in the Scoping Report and Agreement of potential Agreed Agreed Agreed Agreed Scoping Opinion. impacts to be assessed and (18/11/19) (18/11/19) (18/11/19) (18/11/19) those scoped out To include assessment of likely significant effects on designated features of the Cromer Shoal Chalk Beds MCZ, Greater Wash SPA and any other designated sites within the zone of influence.



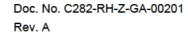


ID	Agreement	Natural England	ММО	Cefas	The Wildlife Trusts	EIFCA	Annex reference	Notes
2.2.2	Agreement of proposed approach to the benthic ecology impact assessment methodology	Agreed (18/11/19)	Agreed (18/11/19)	Agreed (18/11/19)	Agreed (18/11/19)	-		As described in the Scoping Report.  The Marine Evidence Based Sensitivity Assessment (MarESA) method will be used to determine sensitivity using data from the MarLIN.  'Advice on Operations' will also be used to assess impacts within the designated sites.
2.3	Fish and Shellfish Ecology							
2.3.1	Agreement of potential impacts to be assessed and those scoped out	Agreed (18/11/19)	Agreed (18/11/19)	Agreed (18/11/19)	Agreed (18/11/19)	-		As described in the Scoping Report and Scoping Opinion.
2.3.2	Agreement of proposed approach to the fish and shellfish ecology impact assessment methodology	Agreed (18/11/19)	Agreed (18/11/19)	Agreed (18/11/19)	Agreed (18/11/19)	-		As described in the Scoping Report and Scoping Opinion.
2.4	Cromer Shoal Chalk Beds MCZ	and other ma	arine designa	ted sites				
2.4.1	Agreement of proposed approach to MCZ Assessment and potential effects to be assessed	Agreed – See note (02/06/20)	Agreed – See note (02/06/20)	Agreed – See note (02/06/20)	Agreed – See note (02/06/20)	-		As described in the Scoping Report and Scoping Opinion.  A draft MCZ screening assessment has been shared with ETG members.  The ETG stated that effects on bedload sediment transport should be screened in. The screening report will be updated accordingly.  This will be followed by MCZ Assessment, supported by a cable installation/trenching assessment e.g. CSIP or similar.





ID	Agreement	Natural England	ММО	Cefas	The Wildlife Trusts	EIFCA	Annex reference	Notes
								The proposed approach and potential effects to be assessed will be informed by the results of the relevant project surveys.
2.4.2	Agreement of proposed approach to HRA and potential effects to be assessed	-	-	-	-	-		As described in the Scoping Report and Scoping Opinion.  A HRA screening exercise will be completed as part of the EIA process to determine if the Projects are likely to have a significant effect on the interest features of European sites, followed by shadow appropriate assessment as necessary.  Conservation advice package 'Advice on Operations' will also be used to assess impacts within the designated sites.  The proposed approach and potential effects to be assessed will be informed by the results of the relevant project surveys.
2.4.3	Agreement on MCZ Assessment conclusions	-	-	-	-	-		The ETG stated that it is expected that the final MCZ Assessment, as a minimum, will follow the Hornsea Project Three MCZ assessment.
3	ETG3 3 <sup>rd</sup> February 2021							
Agree	ment of mitigation measures and	monitoring						
3.1	Agreement of mitigation measures	-	-	-	-	-		See 3.2 notes
3.2	Agreement of Measures of Equivalent Environmental	-	-	-	-	-		Natural England stated they anticipate having any upfront discussions on avoiding, reducing and mitigating impacts as soon as





ID Natural ММО Cefas The **EIFCA** Agreement Annex Notes **England** Wildlife reference Trusts possible so that should a stage two assessment be required MEEB can be Benefit (MEEB) with the Cromer Shoal MCZ explored prior to the start of examination.

	Natural England	MMO/Cefas	TWT	EIFCA	Notes					
ΓG4 16 August 2021										
neral Cross-Topic Matters										
DD will be used to install e export cable(s) at landfall xiting ~1,000m from the astline in the subtidal) and erefore intertidal impacts e avoided and do not quire assessment.	Agreed as long as no access to intertidal by vehicles/machinery during installation works. (29/9/2021). There will need to be a new assessment and permissions if HDD become no longer feasible.	Defer to Natural England	Not present	Defer to Natural England						
ology, Oceanography and Phy	sical processes (MGO	PP)								
andbanks to be included as parate receptor within GOPP assessment. The list MGOPP receptors is erefore agreed i.e:  Cromer Shoal Chalk Beds	Agreed (29/9/2021)	Agreed (12/08/21)	Not present	Defer to Natural England						
andk par GOI MG eref	panks to be included as ate receptor within PP assessment. The list GOPP receptors is ore agreed i.e:	become no longer feasible.  y, Oceanography and Physical processes (MGO panks to be included as attereceptor within PP assessment. The list GOPP receptors is fore agreed i.e:  become no longer feasible.  Agreed (29/9/2021)	become no longer feasible.  y, Oceanography and Physical processes (MGOPP)  panks to be included as atte receptor within PP assessment. The list GOPP receptors is fore agreed i.e:  pomer Shoal Chalk Beds	become no longer feasible.  y, Oceanography and Physical processes (MGOPP)  panks to be included as atte receptor within PP assessment. The list GOPP receptors is fore agreed i.e:  pomer Shoal Chalk Beds	become no longer feasible.  y, Oceanography and Physical processes (MGOPP)  panks to be included as atte receptor within PP assessment. The list GOPP receptors is ore agreed i.e:  pomer Shoal Chalk Beds  become no longer feasible.  Agreed (29/9/2021)  Agreed (12/08/21)  Agreed (12/08/21)  Agreed (12/08/21)  Agreed (12/08/21)  Agreed (12/08/21)					





ID	Agreement	Natural England	MMO/Cefas	TWT	EIFCA	Notes
	Coastline     Sandbanks					
4.2	RHDHV to use CEFAS, 2016 report <sup>1</sup> on suspended sediment climatologies which will ensure adequate consideration of the baseline SCC environment.	Not agreed. Discussion to be had with CEFAS before agreeing this	Agreed (03/02/21)	n/a	n/a	Cefas stated agreement at ETG5
4.3	Additional scour pit modelling not required since scour protection will be used in areas subject to scour and monitoring of scour and secondary scour will be undertaken to be secured through the In-Principle Monitoring Plan	Not agreed. Secondary scour not considered here so unable to agree	Defer to Natural England	Not present	Defer to Natural England	
4.4	Dudgeon Offshore Wind Farm (DOW) and Sheringham Shoal Offshore Wind Farm (SOW) plume modelling results provide suitable analogues and following further interpretation of these results within the ES chapter, project specific plume modelling is not required for SEP and DEP.	This is still under discussion as the minutes reflect	Defer to Natural England	Not present	Defer to Natural England	


Page 56 of 93

<sup>&</sup>lt;sup>1</sup> Cefas (2016). Suspended Sediment Climatologies around the UK. Report for the UK Department for Business, Energy and Industrial Strategy offshore energy Strategic Environmental Assessment Programme.





ID	Agreement	Natural England	MMO/Cefas	TWT	EIFCA	Notes
4.5	In order to demonstrate the lack of significant effects on waves, RHDHV will review wave modelling undertaken for the Hornsea Projects and incorporate any findings within the SEP and DEP MGOPP ES assessment.	Ongoing, the best available evidence should be used		Not present	n/a	Superseded by 5.4. Wave modelling now being undertaken.
4.6	Footprints of secondary scour will not be factored into the worst case scenarios for direct impacts because they cannot be quantified and are not comparable in terms of impact pathways to the use of scour protection.	n/a	n/a	Not present	n/a	
MWSQ				•		
4.7	The suite of contaminants tested for (as set out within the MWSQ chapter and benthic characterisation appendices) is agreed.	Pending update / agreement by the MMO	Still under discussion	Not present	n/a	NE comment: See Comments above [response to ETG4 minutes], there is additional PAH data within Appendix 10.2 [and Appendix 10.1 of the PEIR] Baseline report that meets the MMO analyte requirements. However the issue of the Fugro laboratory methodology requires approval by the MMO.
Benthic	;					
4.8	Cumulative zone of potential influence of 10km is appropriate for benthic cumulative assessment.	Agreed (29/9/2021)	Agreed	Not present		
Fish an	d Shellfish Ecology					





ID	Agreement	Natural England	MMO/Cefas	TWT	EIFCA	Notes				
4.10	Underwater noise modelling from concurrent piling between SEP and DEP to be undertaken and included in the assessment. Behavioural contours to also be included.	Agreed (29/9/2021)	Defer to Natural England	Not present	Defer to Natural England					
Cromer	Shoal Chalk beds MCZ Assessr	nent								
4.11	Seabed disturbance from UXO detonation to be included in the Cromer Shoal Chalk Beds MCZ assessment, following the same approach and assumptions as adopted for the marine mammals assessment for consistency.	Agreed (29/9/2021)	Defer to Natural England	Not present	Defer to Natural England (Fisheries Liaison Officer liaise with fishermen)					
4.12	Only SOW and DOW operation impacts to be included in the MCZ cumulative assessment. It is not appropriate to include SOW and DOW construction impacts however detail from SOW and DOW monitoring to be considered as appropriate.	Agreed (29/9/2021)	Defer to Natural England	Not present	Defer to Natural England					
5	ETG5 14 March 2022			•						
Genera	General CSIMP/MCZA Matters									
5.1	It is agreed that an HDD exit point in a soft sediment area of the MCZ (avoiding areas of outcropping chalk reef) will minimise impacts on the most	Agreed	Defer to Natural England	Not present	Defer to Natural England (FLO					





ID	Agreement	Natural England	MMO/Cefas	TWT	EIFCA	Notes
	sensitive features of the MCZ.				liaise with fishermen)	
5.2	The range of embedded and additional mitigation measures described in the draft Outline Cable Specification and Installation Monitoring Plan (CSIMP) [now the Outline Cromer Shoal Chalk Beds MCZ CSIMP] (section 1.6) are appropriate for avoiding, minimising and mitigating potential impacts in the MCZ.	Still under discussion	Still under discussion	Not present	Defer to Natural England	
Marine	e Geology Oceanography and Phy	sical Processes				
5.4	It is agreed that modelling of potential changes to wave regime as a result of the presence of the SEP, DEP, SOW and DOW offshore wind farms only, is appropriate to inform the EIA.	n/a	Still under discussion	Not present	n/a	Wave climate modelling provided within Appendix 6.2 (document reference 6.3.6.2) of the ES
Benthi	c Ecology		•	•	•	•
5.5	Deviation from the MarESA sensitivity classifications for the biotopes recorded is acceptable since the assessment considers the wider presence of the biotope across the region and therefore a reduction in sensitivity from 'high' to	This is still under discussion	This is still under discussion	Not present	Defer to Natural England	Cefas indicated that this approach sounded sensible during meeting

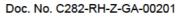




ID	Agreement	Natural England	MMO/Cefas	TWT	EIFCA	Notes
	'medium' is appropriate. However, Annex I / UK BAP priority habitat S. spinulosa reefs that can be associated with biotope A5.611 and the UK BAP priority habitat 'peat and clay exposures with piddocks' which can be associated with biotope A4.231, will remain as high sensitivity.					

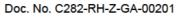
# **Marine Mammals ETG Agreement Log**

ID		Natural England	ММО	Cefas	The Wildlife Trusts	Notes				
1 ETG	1 ETG 1 2/12/2019									
1.1 Ag	greement of baseline status									
1.1.1	Marine mammal species of interest are harbour porpoise, white- beaked dolphin, minke whale, grey seal, and harbour seal	Agreed (3/12/19)	Agreed (3/12/19)	Agreed (3/12/19)	Agreed (16/12/19)					
1.1.2	Agreement of data sources for marine mammal baseline	Agreed (3/12/19)	Agreed (3/12/19)	Agreed (3/12/19)	Agreed (16/12/19)	As listed in the scoping Report and ETG meeting slides.				
1.1.3	Agreement of site specific surveys approach	Agreed (3/12/19)	Agreed (3/12/19)	Agreed (3/12/19)	Agreed (16/12/19)	As described in the Scoping Report and further in ETG meeting slides.				






ID		Natural England	ММО	Cefas	The Wildlife Trusts	Notes
1.1.4	Agreement of approach to estimating marine mammal density	Agreed (3/12/19)	Agreed (3/12/19)	Agreed (3/12/19)	Agreed (16/12/19)	Density estimates from site-specific surveys (where possible) SCANS-III density estimates for survey block O SMRU seal at sea data Density estimates will be based on relevant worst-cast (i.e. highest) values.
1.1.5	Agreement of marine mammal reference populations	Agreed (3/12/19)	Agreed (3/12/19)	Agreed (3/12/19)	Agreed (16/12/19)	As listed in the scoping report and ETG meeting slides. Not currently known when reference populations will be updated. ETG agreed that PEI review stage is the cut off for inclusion of new baseline data and impact reassessment, although a clarification note may be required after this cut off.  The harbour porpoise population estimate for the SNS SAC should be referenced in the assessment, e.g. as an appendix to the PEIR that can be referred to in the ES, in addition to the MU estimate
1.1.6	Agreement of key seal haul-out sites	Agreed (3/12/19)	Agreed (3/12/19)	Agreed (3/12/19)	Agreed (16/12/19)	As described in the Scoping Report and ETG meeting slides.
1.2 Ag	reement of assessment methodology					
1.2.1	Agreement of marine mammal SACs to be assessed in the HRA	Agreed (3/12/19)	Agreed (3/12/19)	Agreed (3/12/19)	Agreed (16/12/19)	The Wash and North Norfolk Coast SAC Humber Estuary SAC





ID		Natural England	ММО	Cefas	The Wildlife Trusts	Notes
						Southern North Sea SAC
						Other European Designated Sites where there is the potential effect on foraging seals, e.g. designated sites within 80km for harbour seal and 100km for grey seal (this may be extended to 125km for grey seal – see minutes of ETG1).
1.2.2	Agreement of potential impacts to	Agreed	Agreed	Agreed	Agreed	As listed in the Scoping Report,
	be assessed and those scoped out	(3/12/19)	(3/12/19)	(3/12/19)	(16/12/19)	Scoping Opinion and ETG meeting slides.
1.2.3	Agreement of proposed approach	Agreed	Agreed	Agreed	Agreed	As described in the Scoping Report
	to underwater noise modelling	(3/12/19)	(3/12/19)	(3/12/19)	(16/12/19)	and ETG meeting slides. Impact piling and UXO clearance to be modelled. NOAA (2018) thresholds will be used in addition to Southall <i>et al.</i> (2019).
1.2.4	Agreement of proposed approach	Agreed	Agreed	Agreed	Agreed	As described in the Scoping Report
	to the impact assessment methodology	(3/12/19)	(3/12/19)	(3/12/19)	(16/12/19)	and ETG meeting slides.
.2.5	Agreement of proposed approach	Agreed	Agreed	Agreed	Agreed	As described in the Scoping Report
	to the cumulative impact assessment methodology	(3/12/19)	(3/12/19)	(3/12/19)	(16/12/19)	and ETG meeting slides.
1.2.6	Agreement of proposed approach	Agreed	Agreed	Agreed	Agreed	As described in the Scoping Report and ETG meeting slides.
	to HRA and potential effects to be assessed	(3/12/19)	(3/12/19)	(3/12/19)	(16/12/19)	
1.2.7	Agreement of proposed approach	Agreed	Agreed	Agreed	Agreed	As described in the Scoping Report
	to HRA of the Southern North Sea SAC	(3/12/19)	(3/12/19)	(3/12/19)	(16/12/19)	and ETG meeting slides.





ID		Natural England	ММО	Cefas	The Wildlife Trusts	Notes
1.3.1	Agreement of proposed approach to Marine Mammal Mitigation Plans (MMMPs), detailing mitigation measures to reduce the risk of any physical or permanent auditory injury (PTS) to marine mammals during all piling and UXO clearance operations	Agreed (3/12/19)	Agreed (3/12/19)	Agreed (3/12/19)	Agreed (16/12/19)	As described in ETG meeting slides.  Separate MMMPs will be produced pre-construction for piling and UXO clearance operations.  TWT to be named in the draft MMMP and included in discussions related to post-consent monitoring and mitigation.
1.3.2	Agreement of proposed approach to developing an In Principle Southern North Sea SAC Site Integrity Plan (SIP), if required.	Agreed (3/12/19)	Agreed (3/12/19)	Agreed (3/12/19)	Agreed (16/12/19)	As described in ETG meeting slides. TWT to be named in the In Principle SIP and included in discussions related to post-consent monitoring and mitigation.
1.3.3	Agreement of proposed approach to developing an In-Principle Monitoring Plan	Agreed (3/12/19)	Agreed (3/12/19)	Agreed (3/12/19)	Agreed (16/12/19)	The In-Principle Monitoring Plan will identify relevant offshore monitoring as required by the deemed marine licence conditions, establish the objectives of such monitoring and set out the guiding principles for delivering any monitoring measures as required.  TWT to be named in the In-Principle Monitoring Plan and included in discussions related to post-consent
1.3.4	Agreement of proposed approach to consultation	Agreed (3/12/19)	Agreed (3/12/19)	Agreed (3/12/19)	Agreed (16/12/19)	monitoring.  ETG meetings will be scheduled following completion of key milestones.



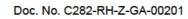
equinor \*\*

ID		Natural England	ММО	Cefas	The Wildlife Trusts	Notes
2.2	Does the ETG agree with the marine mammal species to be assessed in the PEIR and ES for DEP & SEP?	Yes, Natural England is in agreement.	Agreed	-	-	MMO response: The marine mammal species proposed appear to be reasonable (those being harbour porpoise, white-beaked dolphin, minke whale, grey seal and harbour seal). These species cover the four main functional hearing groups as per the National Oceanic and Atmospheric Administration (NOAA) (NMFS, 2018) criteria. However, the MMO defer overall to Natural England for confirmation on the marine mammals to be assessed for the PEIR and ES.
2.3	Does the ETG have any questions on the marine mammal surveys for DEP & SEP?	Natural England has no further questions atthis stage.	The MMO defer comments to Natural England on this matter.	-	-	
2.4	Does the ETG agree with the approach for the harbour porpoise density estimates and reference population (NS MU) to be used in the PEIR and ES assessments for DEP & SEP?	Yes, Natural England is in agreement.	The MMO defer comments to Natural England on this matter.	-	-	
2.5	Does the ETG agree with the approach for the white-beaked dolphin density estimates and reference population to be used in the PEIR and ES assessments for DEP & SEP?	Yes, Natural England is in agreement.	The MMO defer comments to Natural England on this matter.	-	-	





ID		Natural England	ММО	Cefas	The Wildlife Trusts	Notes
2.6	Does the ETG agree with the approach for the minke whale density estimates and reference population to be used in the PEIR and ES assessments for DEP & SEP?	Yes, Natural England is in agreement.	The MMO defer comments to Natural England on this matter.	-	•	
2.7	Does the ETG agree with the approach for the grey seal density estimates and reference population to be used in the PEIR and ES assessments for DEP & SEP?	Natural England is broadly in agreement with the approach. However, the assessmentshould be presented both with and without the Wadden Sea seal population included in the reference population.	The MMO defer comments to Natural England on this matter.	-		
2.8	Does the ETG agree with the approach for the harbour seal density estimates and reference population to be used in the PEIR and ES assessments for DEP & SEP?	Natural England is broadly in agreement with the approach. However, the assessmentshould be presented both with and without the Wadden Sea seal population included in the reference population.	The MMO defer comments to Natural England on this matter.	-	-	






The Wildlife ID **Natural England** MMO Cefas Notes **Trusts** Does the ETG agree with the 2.9 Yes. Natural The MMO defer approach for determining marine England is in comments to Natural mammal sensitivity to be used in agreement. England on this matter. the PEIR and ES assessments for DEP & SEP? 2.10 Does the ETG agree with the Yes. Natural The MMO defer approach for determining marine England is in comments to Natural mammal value and how it will be agreement. England on this matter. used in the PEIR and ES assessments for DEP & SEP? Yes. Natural 2.11 Does the ETG agree with the The MMO defer approach for determining England is in comments to Natural magnitude in the PEIR and ES England on this matter. agreement. assessments for DEP & SEP? Does the ETG agree with the The MMO defer 2.12 Yes. Natural approach for determining impact England is in comments to Natural significance in the PEIR and ES agreement. England on this matter. assessments for DEP & SEP? Should modelling also be The Lucke et al Given that the noise 2.13 conducted using the Lucke et al. modelling will utilise the (2009) criteria for (2009) criteria for PTS, TTS and TTS and PTS most recent, peerbehavioural response in harbour have been reviewed marine porpoise? absorbed in to the mammal noise Southall etal exposure criteria (e.g. (2019) criteria, but Southall et al., 2019 and can still be used NOAA, 2018), the MMO forbehavioural do not believe it is response in necessary to also harbour porpoise. include criteria from Lucke et al. (2009) to





ID		Natural England	ММО	Cefas	The Wildlife Trusts	Notes
			assess PTS and TTS impacts.			
2.14	Does the ETG agree with the approach for underwater noise modelling?	Yes, Natural England is in agreement.	Agreed		-	MMO response: Overall, the MMO agree with the approach for the underwater noise modelling, as detailed in slides 19 – 27 of the presentation pack. The approach refers to recent, peer reviewed noise exposure criteria, e.g. Southall et al. (2019) and NOAA (NMFS, 2018). Furthermore, it appears as though all the potential impacts have been identified and will be assessed. Please note that the MMO will disseminate information in due course regarding the behavioural assessment (details in Annex I for reference), as soon as a position has been agreed. The MMO are aware that Cefas have provided comments on the JNCC draft guidance document (JNCC, 2020). The MMO have no questions regarding the underwater noise modelling at this stage.
2.15	Are there any questions regarding the underwater noise modelling?	None at this time. Natural England notesdetails such as the maximum hammer energy stated in the method statement	The MMO do not have any further comments regarding the potential impacts to be assessed at this stage. As noted above, it appears as though all the potential	-	-	





ID		Natural England	ММО	Cefas	The Wildlife Trusts	Notes
		are currently being reviewed and may therefore provide further comment on this at a later date.	impacts have been identified and will be assessed.			
2.16	The ETG agreed with the potential impacts to be assessed at the previous ETG meeting - are there any further comments on the potential impacts to be assessed for the PEIR and ES for DEP & SEP?	None at this time.	The MMO do not have any further comments regarding the potential impacts to be assessed at this stage. As noted above, it appears as though all the potential impacts have been identified and will be assessed.	-	-	
2.17	Does the ETG agree with the approach for assessing the potential impacts from underwater noise on marine mammals during UXO clearance?	Yes, Natural England is in agreement.	Based on the information provided to date, the MMO believe the proposed general approach for assessing the potential impacts from underwater noise on marine mammals during the construction activities (as noted above) is appropriate.  The MMO understand that for the UXO	-	-	
			assessment, underwater noise modelling will be undertaken based on			



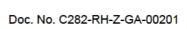


ID		Natural England	ММО	Cefas	The Wildlife Trusts	Notes
			the worst-case scenario, with no mitigation, for the types and sizes of UXO that could be present at DEP, SEP and in the cable route (see slide 23). However, specific details of the UXO modelling are limited at this stage.			
2.18	Does the ETG agree with the approach for assessing the potential impacts from underwater noise on marine mammals during piling at DEP & SEP?	Yes, Natural England is in agreement.	Based on the information provided to date, the MMO believe the proposed general approach for assessing the potential impacts from underwater noise on marine mammals during the construction activities (as noted above) is appropriate.	-	-	
2.19	Does the ETG agree with the approach for assessing the potential impacts of underwater noise on marine mammals from other construction and maintenance activities at DEP & SEP?	Yes, Natural England is in agreement.	Based on the information provided to date, the MMO believe the proposed general approach for assessing the potential impacts from underwater noise on marine mammals during the construction activities (as noted above) is appropriate.	-	-	





ID		Natural England	MMO	Cefas	The Wildlife	Notes
					Trusts	
2.20	Does the ETG agree with the approach for assessing the potential impacts on marine mammals from underwater noise and disturbance from vessels at DEP & SEP?	Yes, Natural England is in agreement.	Based on the information provided to date, The MMO believe the general approach for assessing the potential impacts on marine mammals from underwater noise and disturbance from vessels is reasonable.	-	-	
2.21	Does the ETG agree with the approach for assessing the potential impacts of underwater noise from operational turbines on marine mammals at DEP & SEP?	Yes, Natural England is in agreement.	Based on the information provided to date, the MMO believe the proposed general approach for assessing the potential impacts from underwater noise on marine mammals during the construction activities (as noted above) is appropriate.	-	-	
2.22	Does the ETG agree with the approach for assessing the potential barrier effects from underwater noise on marine mammals for DEP & SEP?	Yes, Natural England is in agreement.	The MMO believe the general approach for assessing the potential barrier effects from noise is reasonable, although defer to Natural England for further comments.	-	-	
2.23	Does the ETG agree with the approach for assessing the	Yes, Natural England is in agreement.	The MMO defer comment to Natural England (and other	-	-	



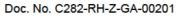


ID		Natural England	ММО	Cefas	The Wildlife Trusts	Notes
	potential vessel collision risk for marine mammals at DEP & SEP?		relevant advisory bodies) on this matter.			
2.24	Does the ETG agree with the approach for assessing the potential disturbance at seal haulout sites for DEP & SEP?	Yes, Natural England is in agreement.	The MMO defer overall comment to Natural England for comments on this matter.	-	-	
2.25	Does the ETG agree with the approach for assessing the potential changes to marine mammal prey resources for DEP & SEP?	Yes, Natural England is in agreement.	The MMO believe the general approach for assessing the potential changes to marine mammal prey resources is reasonable, although defer to Natural England for specific comments on this matter.	-	-	MMO response: The MMO believe that the general approach proposed for assessing the potential disturbance at seal haul-out sites is reasonable. Of relevance, slide 30 states that "the potential for any disturbance at seal haul-out sites, taking into account breeding and moulting periods for grey and harbour seal, will be assessed based on known haul-out sites and their proximity to activities associated with DEP, SEP, the cable route and vessel routes".
2.26	Does the ETG agree with the approach for assessing the potential impacts of changes to water quality on marine mammals and prey for DEP & SEP?	Yes, Natural England is in agreement.	The approach to assessing changes to water quality seems reasonable, however, the MMO defer to Natural England for further comment.	-	-	
2.27	Does the ETG agree with the approach for assessing the potential impacts of	Yes, Natural England is in agreement.	The MMO believe this approach is appropriate.	-	-	



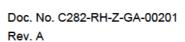


ID		Natural England	ММО	Cefas	The Wildlife Trusts	Notes
	decommissioning on marine mammals for DEP & SEP?					
2.28	Does the ETG agree with the approach for assessing the potential cumulative impacts for marine mammals?	Yes, Natural England is in agreement.	The MMO have no major concerns regarding the approach for assessing the potential cumulative impacts for marine mammals. However, please note that cumulative effects are difficult to assess, and EIA-based cumulative effects assessments (CEAs) led by developers of individual projects have clear shortcomings (when compared to CEAs led by government agencies on a regional and strategic level) (Willsteed et al., 2017).	-		
2.29	Does the ETG agree with the HRA Screening for marine mammals?	Yes, Natural England is in agreement.	The MMO defer to Natural England as the Statutory Nature	-	-	
2.30	Does the ETG agree with the approach for the marine mammal assessments to inform the HRA?	Yes, Natural England is in agreement.	Conservation Body (SNCB) for comments on the HRA. The MMO do not have any major comments or concerns to raise at this time.	-	-	



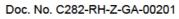


ID		Natural England	ММО	Cefas	The Wildlife Trusts	Notes
2.31	Are there any other recent data sources, information and guidance?	None at this time. If Natural England becomesaware of any data/sources, information or guidance that are relevant to this project and the assessment, we will pass this on as appropriate.	See notes			MMO response: The MMO's advisers at Cefas advised it is acceptable to include (and implement) the recent guidance from JNCC (JNCC Report no.654 2020). This report sets out the SNCBs' advice on assessing the risk of significant disturbance as a result of noise and consequently managing noise disturbance within harbour porpoise sites (e.g. SACs), to avoid a potential adverse effect on site integrity. The report recognises that it will be a challenge for regulators or industry to monitor the daily proposed area/time thresholds i.e. 20% limit per day, in 'real' time. Therefore, careful planning and a good understanding of all the various developments will be required by the regulator.  Please note however, that this JNCC guidance does not supersede the EIA process, where each development and the risks to harbour porpoise are reviewed on a case by case basis.  It the MMO's understanding that the Applicant wishes to apply the Effective Deterrence Ranges (EDRs) provided in the above JNCC guidance document (e.g. 26 km EDR during piling) to the marine mammal disturbance assessments in their ES. Another alternative is to assess



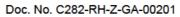


ID		Natural England	ММО	Cefas	The Wildlife Trusts	Notes
						appropriate dose response curve. This would be the Applicant's decision on which approach they wish to use, but either approach would be acceptable.
						Cefas have noted that they will endeavour to pass on any new relevant information that may be useful and/or relevant.
3 Mar	ine Mammal ETG3 July 2021		-			
3.1	UXO clearance will be a separate Marine Licence and not part of DCO submission. However, assessments based on potential worst-case for UXO will be provided for information in the ES, Information for the HRA report, and draft MMMP for UXO.	Agreed (20/07/2021)	Agreed (19/08/2021)	-	No comment (18/08/2021)	
3.2	Further underwater noise modelling for maximum UXO to include: High-order detonation, including donor charge, without bubble curtain High-order detonation, including	Agreed (12/082021)	Agreed (19/08/2021)	-	No comment (18/08/2021)	This information will be used for the draft MMMP for UXO.
	donor charge, with bubble curtain Low-order detonation, such as deflagration					
	Low-yield detonation, such as Hydra method					



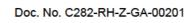


ID		Natural England	ММО	Cefas	The Wildlife Trusts	Notes
	Low-yield detonation, such as Hydra method, with bubble curtain					
3.3	Presentation outlined the proposed options that were being considered for further underwater noise (UWN) modelling.	Pending	Agreed (19/08/2021)	-	No comment (18/08/2021)	Natural England advises that there were also two clarifications on the underwater noise modelling provided in our statutory response:
	It was agreed that ETG would indicate within this agreement log					Modelling continuous sources for 12 hours only in a 24 hour period;
	if any additional information should be included in the further UWN modelling.					Modelling of operational turbine noise sounds.
	modelling.					Natural England requests a response on how these are going to be considered before agreeing to this point.
3.4	Presentation outlined the proposed updated data sources and information in relation to the marine mammal baseline to be included in the updated assessments.	Agreed (24/09/2021)	Defer to Natural England	-	No comment (18/08/2021)	Natural England requests that the wording of this agreement is clarified; specifically that the "presentation outlined the proposed update data sources and information in relation to the marine mammal baseline to be
	It was agreed that ETG would indicate within this agreement log if any additional data sources and information should be included in the updated assessments.					included in the updated assessments". This clarification is needed as there are several other references, not related to the marine mammal baseline, which Natural England advised including in our statutory response but have not been discussed in the ETG.
						In our statutory response Natural England also advises that the Conservation Objectives of the Moray



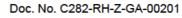


ID		Natural England	ММО	Cefas	The Wildlife Trusts	Notes
						Firth SAC should be updated. This wasn't included in the presentation but should be included in the updated assessments.
3.5	Updates to CIA and in-combination assessments.	Agreed (12/08/2021)	Defer to Natural England	-	No comment (18/08/2021)	Natural England agree to the approach noting that we will need to
	All comments will be addressed.					agree to the list once circulated.
	It is proposed to circulate a list of projects / activities to be considered in the CIA and incombination assessments prior to the next ETG meeting.					
	ETG to review and agree or indicate any other projects / activities that should be included, within two weeks of receiving.					
	To be agreed that cut-off for updates to the CIA and incombination assessments for the DCO submission would be receiving comments from the ETG on the circulated list.					
	However, any further changes would be addressed, if required, in submissions as part of the examination process.					
3.6	Draft MMMPs for UXO and piling to be provided for comments prior to the next ETG meeting.	Agreed (24/09/2021)	Agreed (19/08/2021)	-	No comment (18/08/2021)	Natural England notes that, as per number 9, the draft MMMPs for UXO and piling will be provided prior to the



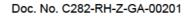


ID		Natural England	ММО	Cefas	The Wildlife Trusts	Notes
						next ETG meeting. Could this please be clarified in the agreement log.
3.7	The draft In Principle Site Integrity Plan (IPSIP) to be provided for comments prior to the next ETG meeting.	Agreed (24/09/2021)	Agreed (19/08/2021)	-	No comment (18/08/2021)	Natural England advises that an IPSIP is needed for the project. This should be clarified within this agreement wording.
4 ETC	6 4 14/02/2022					•
4.1	The assessments in the ES and RIAA will be based on the worst-	Not agreed – see note.	No comments	-	Not present	Natural England comments received by email on 24 <sup>th</sup> September 2021:
	case density estimates for grey and harbour seal.					We acknowledge that the Carter et al. (2020) paper presents 'relative' at-sea maps, whereas Russell et al. (2017) presents 'absolute' at-sea maps, the latter of which is more readily useable by industry in impact assessments. However, Appendix 2 at the end of Carter et al. (2017) gives an example of how to convert the relative into absolute using scalars. There is a caveat to this approach in that the scalars are currently under review (as detailed in Carter et al. (2020)). Nevertheless, Carter et al. (2020) can be used to generate absolute densities needed in impact assessments, using the method in Appendix 2. We note that the scalars used by Carter et al. (2020) are the same as those used to calculate the absolute density estimates in Russell et al. (2017), therefore any issues



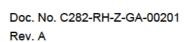


ID	Natural England	ММО	Cefas	The Wildlife Trusts	Notes
					with the scalars applies to both papers.
					More generally, the entire report by Carter et al. (2020) is an upgrade on the papers (e.g. Russell et al. 2017) that has come before it, and is written by the same team. The habitat preference maps include the most recent data from seal telemetry and an updated approach to habitat usage. Our understanding from the authors is that there are uncertainties with both the usage maps and the habitat maps, but the habitat maps have fewer uncertainties. Carter et al. (2020) have presented a relative index, so that when (if) scalars are updated, they can be applied and the maps are still of use. We are open to developers using Carter et al. (2020) alongside Russell et al. (2017) if they wish, for context, however we consider that Carter et al. (2020) is the more appropriate to use.
					Natural England comments following ETG meeting on 14 <sup>th</sup> February 2022
					Natural England maintains the aforementioned position on the preferential use of Carter <i>et al.</i> (2020) over Russell <i>et al.</i> (2017). For the reasons mentioned above, we advise that Carter <i>et al.</i> (2020) should be used as it is the most accurate



equinor \*\*

ID		Natural England	ММО	Cefas	The Wildlife Trusts	Notes
						representation of seal density, even if it does not produce the highest densities for the project area when compared to Russell <i>et al.</i> (2017).
						Applicant response: Carter <i>et al.</i> (2020) has been used in the ES and Report to Inform Appropriate Assessment to estimate grey and harbour seal at sea densities.
4.2	In the ES CIA, geophysical survey assessments are based on all	Agree with paragraph 2.	No comments	-	Not present	Natural England comments following ETG meeting on 14 <sup>th</sup> February 2022
	marine mammals within 5km of the vessel being disturbed.  However, as a precautionary approach, the assessment of the potential disturbance of harbour porpoise in the SNS SAC in the RIAA will also include the possible disturbance from the survey area	More information needed to support paragraph 1 (see notes).				The Applicant's rationale behind using a 5km disturbance range from the vessel as a point source is in part reliant on the assumption that animals will return to the area immediately once the vessel has passed and disturbance has ceased. Evidence is required to support this point.
	as assessed in BEIS (2020).					With regard to the RIAA, any disturbance within a day is assumed to last for 24 hours for the purposes of assessing against the 20% daily threshold. This is in accordance with the SNCB noise guidance (JNCC, 2020). Therefore the Applicant must take into account the total area of noise disturbance from geophysical surveys that could occur within a 24 hour period. BEIS (2020) present a scenario for this in paragraph 18.170. We do not object to the Applicant

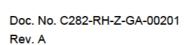




ID		Natural England	ММО	Cefas	The Wildlife Trusts	Notes
						using this figure in BEIS (2020) if it is the best available estimate at the time.
4.3	CIA will be based on the latest information available at the time.	Further clarification	No comments	-	Not present	Natural England comments following ETG meeting on 14 <sup>th</sup> February 2022
	In-combination effects for the SNS SAC will be further assessed during the development of the final SIP.	required (see notes).				Does the Applicant propose a cut-off date for identifying the latest information for projects in the CIA and in-combination assessments?

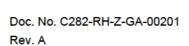
## **MEEB ETG Agreement Log**

ID	Agreement	Natural England	ММО	Cefas	The Wildlife Trusts	EIFCA	Notes			
ETG2 1 <sup>st</sup> O	ETG2 1 <sup>st</sup> October 2022									
0.1 EIFCA added agreement	Management of fisheries Section 6.3.1 In connection with reduction of fishing pressures	N/A	N/A	I/A N/A	N/A	I/A N/A	We acknowledge that measures to reduce fishing pressure have been removed as a potential MEEB option at project level.			
							As recorded in Minute Ref. PB8164-RHD-ZZ-XX-MI-Z-0001PB8164-RHD-ZZ-XX-MI-Z-0001 (01/10/2021 Section 3) and paragraph 129 and 132 of the Draft MEEB Plan version 2 Dec 2021.			
							IFCAs and MMO assess and manage fisheries within Marine Protected Areas (MPAs) (including Marine Conservation Zones (MCZs)) to ensure fishing activities			





ID	Agreement	Natural England	ММО	Cefas	The Wildlife Trusts	EIFCA	Notes				
							are compatible with the conservation objectives of these sites.				
1 Remova	1 Removal of marine litter/debris within the CSCB MCZ										
1.1	Do you agree with the value and function of this MEEB, discussed in Section 6.1.1.2 of the Draft In Principle MEEB Plan?	Natural England advises as with compensation that the removal of marine litter has wider marine benefits but doesn't provide MEEB as a singular option	Defer to Natural England	N/A	Not present	N/A	EIFCA  The category "Marine Litter" is very broad, and it is difficult to be specific as to the value of this MEEB without understanding what type of "litter" is under consideration.  Potential impacts from pots and ropes on chalk could be mitigated by removal of this type of "litter"; However, this removal is already planned for other reasons, and so the "additionality" test would not be met.  EIFCA defer to Natural England.				
1.2	Do you agree with the proposed delivery mechanism discussed in Section 6.1.1.3?	Natural England highlights the expanded upon requirements of Boreas and Vanguard from that of the HP3 approach.	Defer to Natural England	N/A	Not present	N/A	EIFCA  Needs consideration of impacts on fishing opportunities of removal methods.  EIFCA defer to Natural England.				
1.3	Do you agree with the proposed spatial scale discussed in Section 6.1.1.4?	Not agreed	Defer to Natural England	N/A	Not present	N/A	EIFCA  Para 60 seems to suggest that an area of 1800m² would be surveyed, and debris removed from that. This is not the same as removing 1800m² of debris, as the seabed would not be 100% covered.				





ID	Agreement	Natural England	ММО	Cefas	The Wildlife Trusts	EIFCA	Notes
							EIFCA defer to Natural England.
1.4	Do you agree with the proposed timescale discussed in Section 6.1.1.6?	Agreed as all compensation should be delivered prior to construction	Defer to Natural England	N/A	Not present	N/A	EIFCA defer to Natural England.
1.5	Do you agree with the potential impacts of the MEEB discussed in Section 6.1.1.7?	Not Agreed as dredging would also remove site interest feature	Defer to Natural England	N/A	Not present	N/A	EIFCA defer to Natural England.
1.6	Do you agree with the options for monitoring discussed in Section 6.1.1.8?	Not Agreed – please see responses to HP3 21 January 2022	Defer to Natural England	N/A	Not present	N/A	EIFCA defer to Natural England.
1.7	Do you agree with the feasibility conclusions discussed in Section 6.1.1.9?	No Agreed due to on going discussions with regulators and challenges with deliver as currently this is something that should be being done within this site as site management.	Defer to Natural England	N/A	Not present	N/A	EIFCA Technical feasibility of removing debris is likely to be high. Whether this delivers the required benefits is much more open to question. EIFCA defer to Natural England.
2 Remov	val of disused cables and pipelines v	vithin the CSCB MCZ					
2.1	Do you agree with the value and function of this MEEB, discussed in Section 6.1.2.2 of the Draft In Principle MEEB Plan?	Agreed	Defer to Natural England	N/A	Not present	N/A	EIFCA defer to Natural England.





ID	Agreement	Natural England	ММО	Cefas	The Wildlife Trusts	EIFCA	Notes
2.2	Do you agree with the proposed delivery mechanism discussed in Section 6.1.2.3?	Agreed	Defer to Natural England	N/A	Not present	N/A	EIFCA  Need to consider impacts of removal on fishing productivity/opportunities.  EIFCA defer to Natural England.
2.3	Do you agree with the proposed spatial scale discussed in Section 6.1.2.4?	Natural England doesn't agree with a 1:1 ratio. Please see HP3 response 21 January 2022. Where there is the potential for ecological debt then there needs to be a overall net positive to MEEB not just offsetting	Defer to Natural England	N/A	Not present	N/A	EIFCA defer to Natural England.
2.4	Do you agree with the proposed timescale discussed in Section 6.1.2.6?	Agreed as long as ecological debt is addressed	Defer to Natural England	N/A	Not present	N/A	EIFCA defer to Natural England.
2.5	Do you agree with the potential impacts of the MEEB discussed in Section 6.1.2.7?	Agreed – dependent on removal methodology	Defer to Natural England	N/A	Not present	N/A	EIFCA  We note that there is an acceptance that there will be effects (temporary / localised).  Consideration should be given to the assessment of any potential effects, particularly relevant would be reported/recorded effects of any previous removals of infrastructure from chalk areas.  EIFCA defer to Natural England.





ID	Agreement	Natural England	ММО	Cefas	The Wildlife Trusts	EIFCA	Notes
2.6	Do you agree with the options for monitoring discussed in Section 6.1.2.8?	Not Agreed – please see responses to HP3 21 January 2022	Defer to Natural England	N/A	Not present	N/A	EIFCA defer to Natural England.
2.7	Do you agree with the feasibility conclusions discussed in Section 6.1.2.9?	Agreed	Defer to Natural England	N/A	Not present	N/A	EIFCA defer to Natural England.
3 Remova	l of anthropogenic features outside	the CSCB MCZ					
3.1	Do you agree in-principle with the proposed removal of anthropogenic features from within similar habitats to the ones impacted by the Project, but from another location, e.g. an alternative MCZ as discussed in Section 6.2.1 of the Draft In Principle MEEB Plan?	Agreed - as long as stepwise approach to the compensation/MEEB hierarchy has been followed	Defer to Natural England	N/A	Not present	N/A	EIFCA Any such activity (Removal of Anthropogenic Features) would require careful appraisal and design to ensure that it did not impact on fisheries productivity or fishing opportunities.  EIFCA defer to Natural England.
4 Planting	of native oyster beds within the C	SCB MCZ		•		•	
4.1	Do you agree with the value and function of this MEEB, discussed in Section 6.1.3.2 of the Draft In Principle MEEB Plan?	Agreed	Defer to Natural England	N/A	Not present	Partially agreed	EIFCA agree that creation of an oyster bed is likely to increase biodiversity locally. However until all factors (size, location, and future fishability) are known we can't give our full agreement to this MEEB.
4.2	Do you agree with the proposed delivery mechanism discussed in Section 6.1.3.3?	This is really in Section 7 and Not agreed due to not commissioning specialists pre	Defer to Natural England	N/A	Not present	Partially agreed	EIFCA  There is a need to understand why oysters have not "made a comeback" on their own. What is preventing the natural reestablishment of beds? If these conditions






ID	Agreement	Natural England	ММО	Cefas	The Wildlife Trusts	EIFCA	Notes
		consent to design the mechanism					are not addressed, the chances of successful planting may be slim.  (We believe the benefits could be delivered by oyster bed establishment outside the Cromer MCZ, although probably in the vicinity, as discussed in Section 6.4.1)
4.3	Do you agree with the proposed spatial scale discussed in Section 6.1.3.4?	Agreed	See notes	N/A	Not present	N/A	EIFCA  Not possible to provide an answer, as the spatial scale is not defined but rather left open for future agreement with Natural England.
4.4	Do you agree with the proposed timescale discussed in Section 6.1.3.6?	Under discussion and dependent on 4.2 above	Defer to Natural England	N/A	Not present	Partially agreed	EIFCA  It may well be possible to conduct the steps required to achieve initial planting within these timeframes (the UK – DEEP – is probably the closer to local conditions) however we don't feel the bed could be considered "established" within this timeframe.
4.5	Do you agree with the potential impacts of the MEEB discussed in Section 6.1.3.7?	Agreed, but recognise that careful consideration of location is needed as all designated features and also there may be other wider implications	Defer to Natural England	N/A	Not present	Not agreed	EIFCA  Negative impacts which could arise from any required associated management must also be considered. For instance, if there is a requirement that the area identified be closed to certain activities, this should be considered.





ID	Agreement	Natural England	ММО	Cefas	The Wildlife Trusts	EIFCA	Notes
4.6	Do you agree with the options for monitoring discussed in Section 6.1.3.8?	Not Agreed as delivery over the lifetime of the project and beyond must be maintained and managed	Defer to Natural England	N/A	Not present	Partially agreed	EIFCA It is likely that some form of ongoing monitoring would be required for a considerable number of years to ensure that the bed has truly become self-sustaining.
4.7	Do you agree with the feasibility conclusions discussed in Section 6.1.3.9?	Agreed	Defer to Natural England	N/A	Not present	Agreed	EIFCA  There is a need to understand why oysters have not "made a comeback" on their own. What is preventing the natural reestablishment of beds? If these conditions are not addressed, the chances of successful planting may be slim.
	f native oyster beds within the SE			T	T	T	
5.1	Do you agree with the value and function of this MEEB, discussed in Section 6.4.1.2 of the Draft In Principle MEEB Plan?	Not Agreed as it needs to enhance natural biodiversity of the seabed in those locations	Defer to Natural England	N/A	Not present	Agreed	EIFCA  Any such activity (Planting of native oyster beds) would require careful appraisal and design to ensure that it did not impact on existing fisheries productivity or fishing opportunities.
5.2	Do you agree with the proposed delivery mechanism discussed in Section 6.4.1.3?	Not agreed due to not commissioning specialists pre consent to design the mechanism	Defer to Natural England	N/A	Not present	Agreed	EIFCA  It is likely that significantly more work would be needed to identify a suitable site than would be the case if restoration was to be within Cromer MCZ. If restrictions to activities such as commercial fishing become necessary, this must be in dialogue with the local industry and (if relevant) local IFCA.






ID	Agreement	Natural England	ММО	Cefas	The Wildlife Trusts	EIFCA	Notes
5.3	Do you agree with the proposed spatial scale discussed in Section 6.4.1.4?	Agreed	Defer to Natural England	N/A	Not present	N/A	EIFCA  Not possible to provide an answer, as the spatial scale is not defined but rather left open for future agreement with Natural England.
5.4	Do you agree with the proposed timescale discussed in Section 6.4.1.6?	Under discussion and dependent on 4.2 above	Defer to Natural England	N/A	Not present	N/A	EIFCA defer to Natural England.
5.5	Do you agree with the potential impacts of the MEEB discussed in Section 6.4.1.7?	Agreed	Defer to Natural England	N/A	Not present	Agreed	EIFCA  Agree that these are likely impacts. Impacts on fishing opportunities would need to be carefully assessed and mitigated in some way.
5.6	Do you agree with the options for monitoring discussed in Section 6.4.1.8?	Not Agreed as delivery over the lifetime of the project and beyond must be maintained and managed	Defer to Natural England	N/A	Not present	Partially agreed	EIFCA  It is likely that some form of ongoing monitoring would be required for a considerable number of years to ensure that the bed has truly become self-sustaining.
5.7	Do you agree with the feasibility conclusions discussed in Section 6.4.1.9?	Agreed	Defer to Natural England	N/A	Not present	Agreed	EIFCA  There is a need to understand why oysters have not "made a comeback" on their own. What is preventing the natural reestablishment of beds? If these conditions are not addressed, the chances of successful planting may be slim.



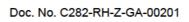


ID	Agreement	Natural England	ММО	Cefas	The Wildlife Trusts	EIFCA	Notes
6.1	Do you agree with the value and function of this MEEB, discussed in Section 6.2.2.2 of the Draft In Principle MEEB Plan?	No agreed as there is expectation it would more than offset the impacts	Defer to Natural England	N/A	Not present	N/A	EIFCA defer to Natural England.
6.2	Do you agree with the proposed delivery mechanism discussed in Section 6.2.2.3?	Agreed – but would be for expanding the MPA network not just focusing on MCZs	Defer to Natural England	N/A	Not present	Not agreed	EIFCA  The current MPA network has been designed to meet the legislative requirements. Any additional designations will impose restrictions on other legitimate activities, without providing any benefit to those activities.  Were this option to be taken forward, as well as site selection and designation process costs - which the applicant has offered to financially support, there would also be ongoing additional burden on managers/regulator. The applicant should also provide ongoing financial support for assessment, management and enforcement of activities and condition monitoring in any new additional designated area.
6.3	Do you agree with the proposed spatial scale discussed in Section 6.2.2.4?	Agreed	Defer to Natural England	N/A	Not present	Not Agreed	EIFCA  Disagree (with the fundamental principle, therefore not possible to "Agree" with this).



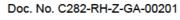


ID	Agreement	Natural England	ММО	Cefas	The Wildlife Trusts	EIFCA	Notes
6.4	Do you agree with the proposed timescale discussed in Section 6.2.2.6?	Agreed – that it will take several years for designation but protection mechanisms may be possible prior to designation	Defer to Natural England	N/A	Not present	N/A	EIFCA No comment
6.5	Do you agree with the potential impacts of the MEEB discussed in Section 6.2.2.7?	Agreed	Defer to Natural England	N/A	Not present	Agreed	EIFCA  As this would be an action that would impose restrictions on one or more commercial activities for the benefit of another commercial activity, any such impacts must be carefully and thoroughly considered, quantified and minimised /mitigated.
6.6	Do you agree with the options for monitoring discussed in Section 6.2.2.8?	Under discussion	Defer to Natural England	N/A	Not present	N/A	EIFCA defer to Natural England.
ETG 3 21st	February 2022		•				
7.1	Do you agree that the planting of oyster reef in the MCZ is the primary measure to be investigated by Equinor?	Natural England advises that this option has ecological merit	Defer to Natural England	N/A	Not present	Agreed	EIFCA  Agree that this should be the primary measure to be investigated, however Eastern IFCA will not be supportive of measures that will have an overall adverse impact upon fishing activities and opportunities (as agreed by Eastern IFCA 41 <sup>ST</sup> Authority meeting 9 <sup>th</sup> September 2020.)



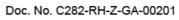


ID **Agreement Natural England** MMO Cefas The **EIFCA** Notes Wildlife Trusts This is subject to 7.2 Do you agree that most Defer to N/A Not **EIFCA** Agreed further information Natural appropriate backup measure present Should the creation of an oyster reef within is the planting of oyster reef being presented as England the MCZ have an adverse impact upon in the array areas? set out above current fishing activities, Eastern IFCA will consider this option to be their preferred option, as this location is unlikely to conflict with current fishing activity. 7.3 Do you agree that given that Not agreed as the Defer to Not **EIFCA** N/A Agreed the subtidal sand feature Natural cable protection present Whilst we agree that a future oyster reef which will potentially be lost could also impact on England would likely provide higher biodiversity does not support a diverse reef like areas. This than an equivalent area of subtidal sand, it community, oyster reef would is really two should be noted that the two habitats are provide an enhanced function separate points. not directly comparable. It is not the case in terms of biodiversity e.g. that oyster reef provides a higher "score" potential nursery grounds for on the same scale than subtidal sand, but fish etc? rather that they provide different habitat services. 7.4 In terms of defining the stage Natural England Defer to N/A Not Not **EIFCA** at which the oyster reef could believe that realistic Natural present agreed This must be considered pre consent. The England potentially be sustainably high level criteria approach to be taken in connection with fished, do you agree that this should be agreed as this will shape Eastern IFCA's position on should be discussed post early as possible the proposed MEEB measure. consent in consultation with given interested Eastern IFCA suggests that the potential to the steering group and would party concerns fish the oyster bed should be set out in the form part of the existing MEEB plan (i.e. for agreement in the DCO) review of fisheries as an additional, planned benefit of the management measures in the measure, in recognition that MCZs are MCZ? sustainable-use sites, not no-take zones. The same plan should include criteria for when the oyster bed could be fished, for





ID	Agreement	Natural England	ММО	Cefas	The Wildlife Trusts	EIFCA	Notes
							example when the bed is recognised as being "established" (based on density? Age composition? Self-stocking? Extent?), and make it clear that any fishing activity on the bed would be subject to it being managed in alignment with the MCZ's conservation objectives as well as with fishery sustainability goals. Although we will not know in advance when the bed will be deemed suitable for fishing, and it could be a long time (25 years +), we can and should state (in the MEEB plan) these criteria that would need to be met before it could be fished.
							N.B. Eastern IFCA has an agreed position (see comment in 7.1 above).
							Disagree that this "would form part of the existing review of fisheries management measures in the MCZ". Over time, if the measure is successful, the oyster bed and a potential fishery for it would be incorporated into the local fisheries regulator (Eastern IFCA)'s routine work of managing fisheries within marine protected areas. But initially the placement of the bed and potential need for fisheries restrictions over it represents an additional work burden for Eastern IFCA and we would seek for this work to be funded by Equinor, including the ongoing monitoring of the bed.





	~		Λ
$\boldsymbol{r}$	е٧	١.	~

ID	Agreement	Natural England	ММО	Cefas	The Wildlife Trusts	EIFCA	Notes
7.5	Do you agree that the area of search for determining feasibility of oyster reef planting should focus on the areas identified in Plate 1 (see below) of Natural England's advice broadening out to the wider north western portion of the MCZ and focus on subtidal sediment features avoiding potentially sensitive habitats e.g. chalk, reef etc.?	Agreed	Defer to Natural England	N/A	Not present	Not agreed	EIFCA Concerns raised that the 'previous oyster bed evidence' relates to historic fisheries shell deposit grounds. In this context, we don't agree that Plate 1 should be titled "evidence of previous native oyster beds".  Any potential site should be selected based on current environmental factors that are most agreeable to support the success of the MEEB.  An effective appraisal of all environmental factors, to gain an understanding as to why native oysters have not re-established naturally should be undertaken. It would also be beneficial to find out whether native oyster beds were present in the MCZ historically – although it could be difficult to find any evidence for this. It should not be assumed that fishing is the only cause of decline in oyster stocks and distribution, and all relevant environmental factors must be considered.  As this is an MCZ social and economic factors should be considered when evaluating any intervention, even those for conservation benefits such as MEEB.

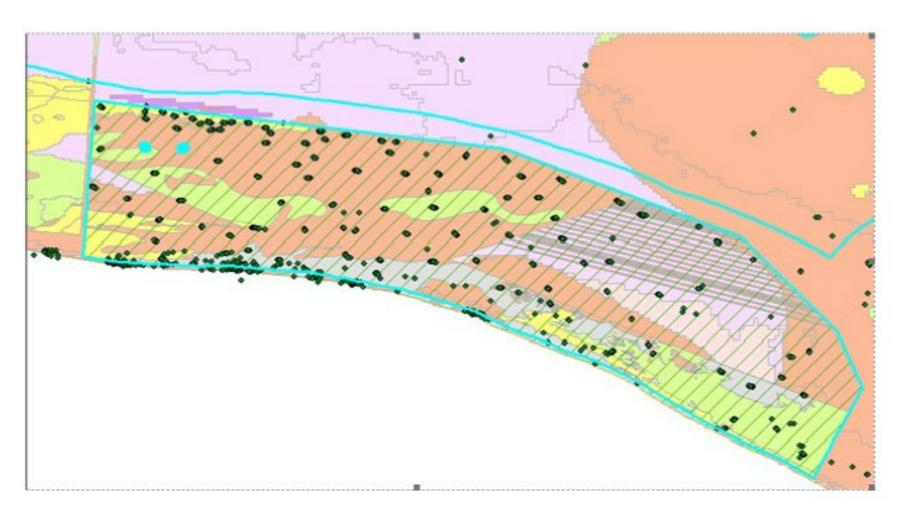


Plate 1: Location (Light Blue Dots) of Evidence of Previous Native Oyster Beds within Cromer Shoal Chalk Beds (CSCB) MCZ